

Environment & Society Portal

Suggested citation:	Foreman, Dave, et al., eds., Earth First! 4, no. 5 (1 May 1984).
	Republished by the Environment & Society Portal, Multimedia Library.
	http://www.environmentandsociety.org/node/6852

All rights reserved. The user may download, preserve and print this material only for private, research or nonprofit educational purposes. The user may not alter, transform, or build upon this material.

The Rachel Carson Center's Environment & Society Portal makes archival materials openly accessible for purposes of research and education. Views expressed in these materials do not necessarily reflect the views or positions of the Rachel Carson Center or its partners.



EARTH FIRST! **BELTANE EDITION**

May 1, 1984

Vol. IV, No. V

THE NO-COMPROMISE ENVIRONMENTAL JOURNAL

ONE DOLLAR

CARVING UP THE CABINET MTS WILDERNESS MINERS AND FREDDIES VS. THE BIG BEAR

ROUND RIVER RENDEZVOUS The 1984 Earth First! Round River Rendezvous will take place in western Montana near the Cabinet Mountains Wilderness Area the weekend of July 7-8. A major rally to protest Forest Service destruction of wilderness and grizzly habitat in the northern Rockies in general, and mining in the Cabinet Mountains Wilderness in specific will be held on Saturday, July 7. A non-violent preparation will be offered during the Rendezvous and plans will be developed for non-violent direct action to stop mineral development in the Cabinets.

Although a complete list of speakers and musicians for the rally had not been confirmed at press time, reknowned activist singer Utah Phillips and Oregon tree-hugger and songstress Cecelia Ostrow will provide music. Grizzly bear expert Jasper Carl-ton will speak, as will Dave Foreman.

The Round River Rendezvous is the Earth First! gathering of the year. Plan your schedule now to attend. Details will be forthcoming in the June 20 Earth First! and in a flyer to be mailed in late May.

INSIDE

	* Owynee	rg4
	* Middle Santiam Blockade	Pg 7
	* Arizona Wilderness	Pg 8
	* Arctic NWR Defaced	Pg 9
	* Bolt Weevils	Pg 10
ļ	* Devall in Australia	Pg 12
	* Tuolumne Rally	Pg 18

by Jasper Carlton and Gary Lawless

"The world is a dead thing for them. The trees and rivers are not alive. The mountains and stones are not alive. The deer and bear are objects. They see no life. They fear. They fear the world. They destroy what they fear. They fear themselves.

Leslie Silko, Storyteller

In some parts of North America the bear is not merely an object. The Cabinet Mountains Wilderness, about 100,000 acres of pristine mountain wilderness in northwestern Montana, is home to the endangered grizzly, as well as big horn sheep, mountain goats, elk, mule deer, wolverine, mountain lion, lynx and a rich backcountry fishery. The Cabinet Mountains Wilderness is one of a very few areas left in the Lower 48 where all these species still occur together in the wild. It is a very sensitive and special wilderness

This is public land, a part of the Cabinet/Yaak grizzly bear ecosystem, one of three major areas designated as a national grizzly bear recovery area. Under provisions of the Wilderness Act, large corporate mineral interests have been conducting mineral exploration activities in the Cabinet Mountains Wilderness for the past few years. December 31, 1983, was the cutoff date for hard rock mineral exploration on other than validated claims in wilderness areas. If final validation of claims is completed, as is expected in the near future, the

corporations holding these claims will probably attempt to concentrate their new mining operations in critical grizzly habitat zones within or adjacent to the wilderness boundaries. Asarco already has one successful silver mine in operation in the Cabinet Mountains about four miles to the west of the wilderness boundary.

If mineral development is now allowed in this area by slipping through the cracks of existing conservation law it would constitute the first major mechanized, industrial assault on a national wilderness since passage of the Wilderness Act of 1964, and one that could collectively wipe out not only any chance for effective recovery of the grizzly in the area but countless other sensitive wildlife species as well. At the same time, an investor

Continued on Pa 5



THE BASTAR PPEAL

Although Earth First! cannot file a national RARE II lawsuit against the United States Forest Service to halt their campaign of destruction in roadless areas across the nation, a powerful legal remedy remains 'available to individuals and local groups to stop the Freddie bulldozers dead in their tracks: administrative appeals based on the 9th Circuit Court's ruling that the RARE II EIS was inadequate. As was pointed out in the Dec. 22, 1983, Earth First!, the Forest Service is planning 9,000 miles of roads and a million and a half acres of timber

sales in RARE II areas. Except in those states where RARE II bills have passed (Colorado, New Mexico, Indiana, West Virginia and Missouri), Administrative Appeals to the Forest Service based on California v. Block against specific development projects in RARE II areas should stop such projects.

Contact your local Forest Service office and determine what development projects are planned for roadless areas. Get a copy of the decision document from the Forest Service and find out whether the decision is still subject to appeal (you must

appeal within a certain time frame) or when it will be. Then file a simple appeal based on the following form (merely fill in the blanks with the proper information). You may want to get a copy of the appeals regulations from the Forest Service.

Done at the right time, a little piece of paper can temporarily stop the destruction of your roadless area more effectively than anything else. The Freddie bulldozers are set to roll this summer. Do not delay. Act now. Stop the Forest Service with appeals.

F.S. Docket No. ___



As we went to press, Earth Firstlers in over two dozen locations protested the role of Burger King and other fast food chains in converting Central American rainforest to beef pasture. Full details next issue. Photo by David Cross.

UNITED STATES DEPARTMENT OF AGRICULTURE **BEFORE THE (reviewing officer's title)**

In re (describe matter, e.g., Big Tree Timber Sale)

(You and/or your organization's name)

Appellants

NOTICE OF APPEAL

Pursuant to 36 C.F.R. S211.18, (appellant's name(s)) hereby requests administrative review of the decision of (name and title of _ to (describe decision, e.g., offer deciding officer) dated timber sale in the _ _ National Forest). The (officer's) decision was in error and not in accordance with the legal requirements of the National Environmental Policy Act as determined by California v. Block, 690 F. 2nd 753 (9th Cir. 1982).

Therefore, appellant requests (name and title of reviewing officer) to (relief requested, e.g., rescind the finding of no significant effect and prepare an ES for action; rescind the Record of Decision action, dated. for ; cancel timber sale).

Dated:

SIGNATURE ADDRESS for (Appellant(s))

EARTH FIRST!

"NO COMPROMISE IN THE DEFENSE OF MOTHER EARTH!"

EARTH FIRST! Journal is published eight times a year. Subscription is \$10 a year PO BOX 235 • ELY, NEVADA 89301 • (702) 289-8636

Around the Campfire

If nothing else, we in Earth First! can put on a damn good show. Take a look at the photo article on our John Muir Birthday Party and Tuolumne Rally. An even bigger show will be the 1984 Round River Rendezvous (the fifth annual!) set for July 7 in the Cabinet Mountains of western Montana. This great annual gathering of EF!ers from around the country will feature a rally against the Forest Service's destruction of wilderness, and preparation for direct action to stop the mineral development of the Cabinet Mountains Wilderness. See our lead article on this issue.

As we went to press, EF!ers in over two dozen locations from Maine to Hawaii held demonstrations at Burger King outlets as part of our campaign against the deforestation of Central America. A complete photo report of the demonstrations and the direction



the campaign will take in the future will be featured in the June 20 EF! I discussed last issue how we were not able to file a national RARE II lawsuit against the Forest Service. Howie Wolke elaborates in Grizzly Den this issue. While we cannot sue nationally, we can file dozens of appeals to stop Freddie destruction of roadless areas. In one

Letters

to the

Editor

of the most important how-to articles ever presented in Earth First!, we tell you how to appeal timber sales and road-building in RARE II areas. Use the fill-in-the-blanks form in this issue. Stop those 'dozers with a little piece of paper. It is up to you!

Ned Ludd continues to attract important contributions. Among many other worthy hints, a veteran Freddie surveyor tells you how to make his job difficult. I'd like to encourage such submissions to Dear Ned Ludd. Some folks think that it is the most important part of Earth First!. While we're on the subject, I'm spending most of my time apart from the newspaper in putting together our long-awaited book EcoDefense: A Field Guide to Monkeywrenching. Publication date is this fall. It's still not too late to submit your expert hints on unconventional defense of the wild.

I've long heard rumors of the resistance mounted by the Bolt Weevils of Minnesota to a giant powerline back in the mid-seventies. We've finally tracked down a veteran of this campaign and are most pleased to offer a history of the greatest environmental resistance movement in American history. Good advice for all of us.

We often rail against the Freddies in these pages but they aren't the only bad guys. The Fish & Wildlife Service has demonstrated they can be as corrupt and venal as any Forest Service timber engineer. Somebody should hang for the travesty described in our article on the Arctic National Wildlife Refuge. But let's not let the Freddies off the hook. They're going after the old growth tall timber in Oregon's Middle Santiam right now. While you read this, there will be Earth First!ers standing in front of bulldozers there. Details will follow in next issue.

There are a lot of ideas in this issue from Bill Devall, Reed Noss and others. Chew on them. Finally, write a letter. One of the great wildlands of America needs your help today. We have developed a proposal for an internationally significant Owhyee Wilderness where Nevada, Idaho and Oregon come together. Please write BLM in support of the Earth First! three and a half million acre wilderness proposal.

Now excuse me. I'm off to follow Cactus Ed's advice and disappear with my sweetie into the wilderness for eight days. -DF

EARTH FIRST! Beltane Edition May 1, 1984 Vol. IV, No. V

Earth First! The No-Compro-mise Environmental Journal is an independent publication within the broad Earth First! movement. Entire contents are copyrighted 1984 but we are more than happy to allow re-printing if credit is given. Earth First! is a forum for the radical environmental movement and responsibility rests with the respective authors and correspondents. While Earth First! does not accept the authority of the heirarchical state, nothing herein is intended to run us afoul of its police power. Agents provocateurs will be dealt with by the Grizzly Defense League on the Mirror Plateau.

Contributions are welcomed and should be typed or carefully printed, *double-spaced*, and sent with an SASE. All contributions should be sent to 230 West 7th Avenue, Chico, CA 95926, except for poetry which should go to Art Goodtimes, Box 1008, Telluride, CO 81435

Dave Foreman, Editor & Publisher Marcy Willow, Associate Editor Wildcat Annie

Subscription Manager Nancy Morton, Merchandise &

Mailing Manager Mike Roselle, Assistant Editor Bill Devall, Contributing Editor Art Goodtimes, Poetry Editor John Seed

Australian Correspondent **Rick Davis**

Japanese Correspondent Howie Wolke, National Forests

Correspondent Don Presley, Wild Rivers

Correspondent Staff: Jack Fisher, Spurs Jackson Jim Stiles, John Zaelit, Marc Brown, Mad Jack Mailing: Chico EF! Group



EARTH FIRST! ADDRESSES

Subscriptions, Merchandise Orders, Donations, Inquiries, General Correspondence, to correspond with Wildcat Annie POB 235, Ely, Nev-ada 89301 (702) 289-8636.

to the Editor, Letters Articles, etc., for Earth Clippings, First!, Road Show, Topo Map orders, to correspond with Dave Foreman: 230 W. 7th Ave., Chico, California 95926 Chico, Califor (916) 343-6547.

CLIPPINGS Please send any newspaper clippings mentioning Earth First! or subjects of interest to us at 230 W. 7th Ave., Chico, CA 95926. Thank you! SUBSCRIBE

TO EARTH FIRST!



Be sure to indicate if you wish your name and location to appear or if you wish to remain anonymous. Send to 230 West 7th Avenue, Chico, CA 95926

Dear EF!

How about BLMishes as an epithet for the BLM? - Johnny Horizon

Dear EF!

You are looking for a name for the BLM to go with the "Freddies" for the Forest Service? How about bulemics in honor of the disease of starvation, gorging and vomiting? It fits them and their initials BLM. - NYC

EARTH FIRST! Page 2

I just saw a copy of EF!. My heart jumps when I hear about other people fighting for the environment. I have been active in the 'pump wars' here in Bucks County for the past few years. Have laid down in front of bulldozers and been dragged off by the ever-present state troopers in their Darth Vadar get-ups. It's not scary when you know why you're doing it and when you know you're not alone - that there are Earth soldiers all around the world doing the same thing. We are savoring a moment of victory now - construction is halted - but who knows for how long?

- Pennsylvania

Dear EF!

I'm a peaceful man who is getting crankier with age and knowledge. Could you help me out?

- New York State

Dear Earth First!

I heard about you and what you did in Oregon when even the Sierra Club types gave up. It's about time for some kind of tribe like you in the world. I heard that some of you hug sagebrushes. Anybody that hugs sagebrushes is a friend of mine. It just lightninged and thundered outside, can you imagine that in mild old Puget Sound? Now it's raining hard and fast like over on the Dry Side. I don't know what you do or if you are an organization or what, but I'd maybe like to find out, if somebody would like to write to me or send me a newsletter or something.

I monkeywrenched in my tender youth when it was unknown, and now I do other things that don't

mess up the ordinary working guys' lives so much. I like to draw cartoons, too, but right now my pen ran out of ink. If you need any willing bodies to stand in the way of progress, you can call on me and tell me what's happening and what's needed. I got a family with three kids, but if it's not too far away, we'll make it.

- Seattle

Dear Ladies, Gents, Druids,

How does one loyal to this traveling orb join up? Do you have a newsletter? Annual tribal stomps? Tell me all what you will. At your earliest convenience. Thank you. - SM





Dear EF!

Tom Stoddard raises some important issues in his essay on "Wilderness and Wildlife" (part III). Undoubtedly human population growth is the ultimate problem that must be solved if we are ever to have the kind of healthy, diverse planet we all long for. The problem is certainly enormous: the solutions are indeed tentative and tepid, and they are definitely met with great resistance. Radical measures are called for.

But in advancing some of his recommendations, Stoddard runs squarely into the classic problem of balancing the population issue with the real concerns of civil and human rights; namely, who gets to make the choices? Who decides who gets to live and who has to die? I share Stoddard's contempt for the doctrines of the Catholic Church, but I am no more willing to let Tom Stoddard play God than I am the Pope.

Stoddard argues for increased use of the death penalty as a means of reducing over-population. He urges castration or execution for child molesters, rapists, and other "noxious deviants." Well, one man's noxious deviant is another man's hero or saint. What happens when political power is held by people who hold views different from yours? Might they not use Stoddard's reasoning to eliminate those who dissent, all in the name of population control? Wasn't that Hitler's reasoning, too?

What about assassination? Does Stoddard see it as a legitimate tool to rid the world of those who pollute, plunder, and pave the wilderness and contribute to the extinction of myriad species of wildlife? Stoddard states that he can do without the John Wayne Daceys, Richard Specks, and John Hinkleys But all Hinkley did was try to assassinate Ronald Reagan. Reagan is certainly responsible for more environmental degradation than the comatose octogenarians and birth-defected children that Stoddard wants to do away with. In fact, a strong case could be made that the elimination of Reagan would be the best thing that ever happened to wildlife and wilderness everywhere! By Stoddard's own reasoning, doesn't that make John Hinkley a hero?

I think about these questions a lot, for I, like Stoddard, know that population control is the greatest challenge facing mankind. Radical measures are necessary and time is quickly running out. I don't know the answers; I'm not even sure the answers exist. But I know these concerns lie at the very core of the problem, and they demand a more comprehensive discussion than Stoddard's essay provides.

- Robert Verduin San Francisco, CA

Dearest Earth lovers,

I wholeheartedly support your opinions, attitudes, goals and means of methods! Here in the rural Sierra mountains of California we are currently fighting the spraving of 2.4-D in the Tahoe National Forest, the mining of San Juan Ridge, the recent red-tagging of alternative 'non-code' (non-permit, I should say) homes, etc.... etc.... It goes on and on, getting more and more crazed under the current administration. I want to know, do you know anyone who has felt the 'economic recovery'? No one I know has. "Anyone But Reagan" says it all.

Dear EF!

I was happy to see a mention of the human element in your March cover story on the Burger King protests. The clearing of rainforests for cattle production is an ecological disaster, but it also part of a human disaster affecting millions of third world people. Corporate greed, backed by U.S. strongarm tactics, have long promoted the destructive development your article described.

Two years ago I visisted Nicaragua, a poor country whose people were struggling to rebuild after 70 years of destructive U.S.-inspired "development" policies. The corrupt Somoza family, backed by the U.S., ruled the country for 50 years and amassed a great wealth of its resources, including 40% of its arable land. As plantations of export crops developed, peasants were forced off their land and into lowpaying migrant plantation work not the happy Juan Valdez life of TV coffeeland. An oversupply of cheap labor (high unemployment and poor working conditions) led to unrest, which Somoza sidetracked with his own brand of "land reform.'

Peasants were given a plot of land in the forests near the mountains. After about three years of back-breaking labor, the former forest was hand cleared and the peasants were set to begin their attempt at self-sufficiency. At this point, Somoza's National Guard appeared with an offer the peasants couldn't refuse - move or die. Somoza's cattle herds flourished with the success of the land reform in opening new expanses of rangeland. President Truman's well known line about Somoza says it all: "He may be an s.o.b., but he's our s.o.b.

Our craving for beef, coffee, sugar and bananas has given rise to large corporations who now control the destiny of millions of people and the health of this planet. The U.S. has overthrown a democratic government in Guatemala to save the investments of a banana company. We're waging a war against Nicaragua because its people stood up and said "No more!" How far will these policies take us? It seems to me that if we don't destroy ourselves by warring over these resources, the ecosystem will collapse under the pressures

Earth First! is a welcome move ment in all this. If enough people say "No!" to every link in the destructive chain and at every chance they get, we can turn around the course of destruction. Thanks for the call to action.

-V.OAnchorage, AK

Dear Earth First!

The situation here in Southwestern Coastal Oregon is getting volatile where Mother Earth is concerned. Some of these "cut-'emdown" and "use-'em-up" mental midgets have got this peace-loving, hip-pocket environmentalist about half-worried and half-angry. I guess maybe I spent too long living in the woods and learning to accept the values that exist there to be able to tolerate the buffoons that show up out here to cut, poach, steal and dump. Perhaps the insensitivity they display cuts too deeply into the feelings I have for all living things, something I apparently acquired as an after-effect of the jungles of Vietnam. I'm beginning to think it might be a curse rather than a blessing in this modern world of over-use and abuse ...,

Ah, but the unflappable optimist surfaces for one more gasp, thanks in great part to your organization and its apparent motivating forces. Can it be possible that there are more people that feel about the Earth like I do? .The thought sustains my spirits, even causes them to soar.

I encounter very little evidence of environmental concern on the South Coast of Oregon. People here tend to think in terms that create over-use, over-population, pollution and waste. The main concern, the ever-present hue and cry, is to develop anything and everything, with little regard for consequences other than monetary. Narrow-mindedness would be too complimentary a term for this destructive mindset. We sure could use some support for our forests, their inhabitants (of all species), as well as the beleaguered Pacific Ocean and coastal streams.

To that end, please accept my subscription fee and and the offer to join with you in your pursuit of justice for our silent, suffering Partner, the Earth. – In faith,

·Tim

Dear EF!

Dear EF!

I enjoyed Dave Foreman's article in Environmental Action. It struck a responsive chord. After being co-opted by the system and then losing on top of being sold out, I have given up hope. I doubt whether your alternative offers much hope of succeeding either, but at least it is more emotionally satisfying during the experience. I admire you for keeping up the fight when all looks hopeless.

- Davis, CA

A few years back I got interested in trying to make a truly efficient wood stove. Over a long path of development I finally came up with one and in the process came up with the technology which I believe will prove to be the answer to the "acid rain" problem.

This wood stove produces water as a by-product of its operation. With this water comes unburned pollutants and acids which normally would be emitted into the air. In developing this stove, I did come up with smoke-free stoves so I know they are a part of our future. So far I haven't tried burning coal in it but from what I know of coal at the moment, this fuel should be able to be burned with equally satisfying results.

Now what is interesting about this is that I have been trying to develop this stove commercially for the past one and one-half years, and have not been able to get any assistance on it from either the government or from private sources.

Our system doesn't lend itself to helping private inventors, and as such, I fall into that same pit. Originally I thought because of what I had invented that things would be different for me. It seems that where "acid rain" is of concern to most knowledgeable people, the men heading up our commerce development could care less about the environmental issues.

At any rate, I wanted to let you know that the cure is available and I'm sure it will work its way through the system.some day. Politics and big money I'm afraid are going to stand in the way of any rapid change in this area.

Charles A. Johnson E. 160 Lucas Cr. Rd. Belfair, WA 98528



It's been a long and cold winter

here on the Hoback River, adjacent to the Gros Ventre and Grayback Ridge roadless areas. Spring in northwest Wyoming takes its sweet time in arriving. But arrive, it eventually will. And as new life arises from the waters of old melting snowbanks, so too, will new plans of ecological devastation arise from the old files, plans and dogma of the U.S. Government. The war on wilderness will resume just as certainly as the winter snows receed.

This winter has for me been a busy one, characterized by disappointment, frustration, and perhaps a re-birth of purpose. During the last couple of months we have run into a number of terribly frustrating legal roadblocks which have effectively prevented Earth First! from filing a national RARE II lawsuit against the Freddies. The frustration and disappointment of not being able to take the lawbreaking bureaucracy to court was intense. Since years of experience had conditioned me to measure success largely by the number of successful lawsuits and administrative appeals filed, I began to seriously question the effectiveness of the Earth First! movement. Bogged down in a world of paperwork and legal documents (in preparation for the suit). I had begun to lose sight of why we had founded EF!, and of why I had previously severed my formal relationship with the "straight" conservation movement. I wasn't becoming more moderate by any means; rather, I was simply allowing circumstances of the moment to draw me back into a mode of activism which I'd attempted to leave behind.

Let's face it: old habits are hard to break. For nearly a decade, as I worked for groups such as Friends of the Earth and the Wyoming Wilderness Association, I spent my time organizing, lobbying, appealing timber sales and other developments, testifying, reading and commenting on EIS's, compiling data and statistics, and doing all of the mundane and nerve-wracking tasks which I disliked intensely, never got paid for, but which I did feel needed to be done. I know some environmentalists who actually like fine print and politics. I hate them passionately.

For the most part, somebody needs to play the political games of working within the system. We need that diversity within the movement. But that is the job of the Sierra Club, Audubon, Friends of the Earth, etc. The traditional tactics, even in support of our more "radical" proposals simply do not reflect the primary role of Earth First! as it had originally been envisioned, and as I now firmly believe should remain. Certainly, there will be times when Earth First! has to sue (for example, our successful RARE II suit for the Kalmiopsis), and when we'll need to use other more traditional tactics in pursuit of our non-

THE GRIZZLY DEN

by Howie Wolke THE ROLE OF EARTH FIRST traditional goals. But we must never

lose sight of our primary purpose Earth First! must be the cutting edge of the environmental move ment, taking ecological not political positions on issues. When I helped found EF!, it was partially out of a personal frustration with traditional tactics, partially out of a personal inability to "play the game" any longer, and partially out of a growing disillusionment with the excessive moderation of the environmental movement as a whole. Environmen talism in the U.S. needed a cutting edge: a philosophically pure statement of ecological purpose, against which all other positions could be measured. It also needed an infu sion of new tactics and ideas, new people and new standards by which to measure success. The Earth First! movement would fulfill this new role and because of our efforts we would help make the entire environmental movement stronger and more effective. I believe that we are doing exactly that.

As a matter of fact, after some serious reflection both on the Earth First! movement and on my own personal involvement with EF! feel very good about what we are and where we are heading. True we couldn't pull off our planned national RARE II lawsuit. But the suit was, in fact, a too-late effort to wrestle victory from the esophagus of defeat. The suit should have been filed 5 years ago by the Sierra Club and The Wilderness Society. Ever though we did find it impossible to do the suit, along the way we managed to raise consciousness, shook up a lot of bureaucrats and politicians, secured and discovered some monumentally important documents (such as the D.A.R.N Report), helped to organize a number of groups and individuals who are certain to become effective wil derness defenders, radicalized local state wilderness groups, and, perhaps most importantly, we have begun a serious movement to completely overhaul and reform the U.S Forest Service. We didn't pull off the suit, but we did begin to lay a solid foundation for efforts that will certainly lead to saving some wild ness in the next few years. And that is the bottom line.

Therefore, we must produce, publicize and gather support for ecologically sound wilderness proposals we must demonstrate and blockade while occasionally (especially at the local EF! group level) we must even resort to traditional legal, administrative and political tactics. And at night, we must physically and strategically assault and destroy the machines of destruction. Above all, we must use our ingenuity and imagination. The measure of the success of Earth First! will be the increased success of environmentalism as a whole. Those far-sighted and politically astute environmental leaders will see that; those with tunnel vision will not. So be it.

Page 3

OWYHEE: A BIG WILDERNESS

I do not know whether it was the sun or the song. Both came fluttering gently to my mind on the cool, still, early morning air. I was awake, or at least waking.

The song danced up and down the scale, pure notes and trills, natural and clean and sung from the heart. Eventually the song slipped into a buzz. I knew that song. It was the Lark Sparrow, *Chondestes grammacus strigatus*. Good morning, bird. Good morning, sun.

I blew a few feathers of down away from my face and reached out to pinch off a sprig of big sage. You can turn the leaves gently between your fingers and put them under your nose, and if you are from the intermountain west, you are home.

There was no house here, to be sure. I was in the middle of one of the few vast wildlands remaining in the west. The Owyhee uplands. If I wanted to, I could load my pack and by late evening walk to the spot where Oregon, Idaho and Nevada meet. It is about as isolated a spot as you could find anywhere in the lower 48 states.

To the northeast the Snake River Plain was drained by the large muddy river that further down thrashed its way through Hell's Canyon, the deepest gorge in North America.

To the South, what water that fell and ran somewhere drained into the Humboldt River and disappeared about 140 miles east of the Sierra Nevada. Great Basin county was to the south and west.


Here, on this slightly dipping plateau, water follows the dip -

North. The dry watercourses come together to form sometimesstreams and branches of a river, and eventually become the Owyhee. It is not a very impressive river in August at Rome, where US 95 crosses it. It is quite a different matter for the few hundred whitewater boaters each year who risk life and limb in Class V springtime rapids on the upper Owyhee. And it is a different matter too for the numerous species of wildlife dependent on the ribbon of water.

Beaver and river otter (yes, in the desert) live throughout the river system. Four species of geese and 18 species of ducks use the river. The red banded trout is indigenous. Mule deer, bobcat, mountain lion and bighorn sheep are common. Raptors ply the canyons and hundred on the adjacent plateaus. Over a hundred and twenty species of passerine birds call the Owyhee home.

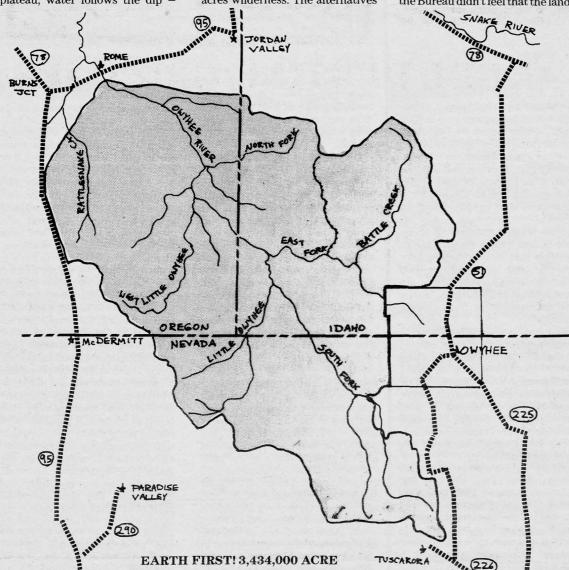
The Owyhee provides food, water and shelter. The water, riparian vegetation, junipers, shrubs, grasses, talus slopes, and 1,000 foot Miocene epoch rhyolite cliffs provide a home for bugs, bats, birds, fishes, mammals. A rich land. Outside of the canyon, plateaus, rolling hills and juniper woodland stretch far away to distant desert mountain ranges. Sage grouse live here, and pronghorn.

It is a huge wilderness. And in February the Boise District of the Bureau of Land Management wrote a draft Wilderness EIS for part of it. The BLM analyzes 5 alternatives from 0 acres wilderness to 436,047 acres wilderness. The alternatives



are sketch mapped at the rear of the document. All are bad, some worse than others. What they share in common is the assumption that what counts is the river canyon, rather than the great wild area itself.

During the inventory hundreds of thousands of acres of de facto wildland were eliminated from wilderness study simply because the Bureau didn't feel that the lands



OWYHEE WILDERNESS PROPOSAL

May 1, 1984

were socially outstanding (they didn't provide outstanding opportunities for solitude or recreation). What remained, predictably, was a disaggregation tenuously linked together by river and canyon.

It was an unacceptable situation and one calling for courage and vision. Once again, the traditional conservation groups have fallen short of the mark. The proposal being generally supported is that concocted by the Committee for Idaho's High Desert. The CIHD proposal does deal with all of the Owyhee country upstream from Rome, Oregon. However, it includes too little area and relies on the BLM WSAs to dictate the issues and the general geographic guidelines. The CIHD proposal is 1.2 million acres.

Earth First! advocates from the tri state area have reviewed the pertinent documents, visited the area and flown over it. Our original intention was to develop a radical proposal. However, that really wasn't necessary. A modest and moderate proposal evolved. It includes 3,434,000 acres.

Our proposal includes 1,267,000 acres of land in Oregon, 1,176,000 acres in Idaho and 991,000 acres in Nevada. It is modest in the sense that it does not address lands (other than a few small pieces in Oregon) outside of the Owyhee watershed upstream from Rome (Jordan Creek, for instance); and moderate because the effects of designation are not great. In excess of 99% of the land within the proposal is publicly owned. No roads of consequence are closed, and no significant mineral resources are included. There are a few minor seedings, water "improvements" and structures, and, of course, fences

We recommend that nearly all livestock use be permanently suspended and all rangeland structures be removed, except at two ranching locations where small numbers of stock could be run on a custodial basis using 19th century technology. These small operations would be cowboy museums. Livestock use on the Owyhee uplands does not constitute good business or good biology. The grazing of livestock certainly isn't compatible with wilderness and it is time that the conservation community started saying so. The solution to a hundred years of rangeland abuse is to simply get the cattle off.

This isn't a radical suggestion. Even in Malhuer, Owyhee and Elko counties livestock grazing on public lands has little to do with regional economies. Nationally, less than 4% of the beef we consume comes from public lands and it normally costs taxpayers two or three times as much to run the livestock program as the livestock operators pay for the forage. There is no need to pander to livestock interests further. Let's just send the ranchers a check, save ourselves tax dollars; and millions of acres of rangeland another century of abuse.

another century of abuse. The EF! proposal is large enough and has enough integrity to once again allow natural forces to shape the landscape. Even so, water quality and streamflow regulations need much improvement on the Duck Valley Reservation and adjacent private lands.

The area contains great diversity. Rolling juniper woodlands, big sage/ bunchgrass, low and silver sage, playas, rims, canyons, water. The 400 bighorn sheep, brought back at great expense and difficulty after extirpation in the first quarter of this century, are doing well and could become common in the country. The pronghorn, once nearly eliminated from the range and still at low numbers could once again roam the plateaus without the encumbrance of fences. Sage grouse could reach pre-historic levels and the once abundant sharp-tailed grouse could return.

The cultural sites that have not yet been disturbed would be free from the airplane and four wheel drive teams that currently prowl the area.

The EIS mentions 8 rare, threatened, or endangered plant species.

Cabinets (cont)

group from the east is attempting to push through a massive new ski resort on Great Northern Mountain, bordering on the east side of the Cabinet Wilderness which could displace bears in a large area and destroy some of the most critical spring habitat required by the grizzly. A high density residential development including a mixture of hotels and condominiums is being proposed for this project.

The opening line of the U.S. Forest Service Cabinet Wilderness information brochure reads "Keeping the Wild in Wilderness." During the summer of 1983 ASARCO had at least 7 exploratory core-drilling rigs, supplied by two support helicopters, working within the wilderness area. At the same time, U.S. Borax had at least 3 helicoptersupported drilling rigs operating in the Rock Peak area of the wilderness. As fall approached, Borax pushed for several more exploratory core-drilling site locations in other areas of the wilderness. Each drilling site, supplied by helicopters, brought the further impact of diesel pumps, site preparation (requiring the cutting of trees and vegetation) and trails resulting from human trampling. Each site removed yet another small piece of critical habitat from grizzly use, further jeopardizing their existence in this already fragile and diminishing range, and demonstrating a disregard for the wilderness values that serve as the basis for the protected status of the area.

These multiple exploratory drilling sites were all completed without an environmental impact statement, so the public was not given adequate opportunity for input into the process. Although the cumulative effect of these operations on the fragile wilderness had to be a negative one, the Forest Service maintains that none of these massive precedent-setting mechanized activities in the Cabinet Mountains Wilderness constituted a major federal action, so no EIS was even seriously considered. In fact, in the rush to allow more and more drill sites before the December 31, 1983, exploratory cut-off date, the public comment period for each new activity was limited to only a few days. This in a national wilderness area, one of the most protected (by law, when enforced) land areas in the United States.

ASARCO has already announced the discovery of what it describes as a "sizeable" silver deposit. There is little doubt that both U.S. Borax and ASARCO will further their destructive efforts in this wildlife-rich wilderness area and that mineral development proposals will be forthcoming in the immediate future.

This is one of the last undisturbed national refuges for the grizzly. Allowing mineral development here could possibly write the final chapter for the grizzly in the Cabinet/ Yaak ecosystem. The area may also contain a small remnant population of mountain caribou, but the Forest Service has failed to support the most basic fieldwork and aerial surveys necessary to determine the population levels remaining in the Cabinet Mountains. Once proven to be there, the caribou would also have to be protected by law.

The Wilderness Act of 1964 and the Endangered Species Act have established standards for allowable activities in national wilderness areas and in the habitat of endangered species. Mechanized mineral development in the Cabinet Wilderness is clearly in conflict with the intent of these laws. It is not the type of activity that present and future users expect as a part of a quality wilderness experience. Under the Endangered Species Act the Forest Service must not take action to avoid jeopardy to the grizzly bear and its habitat. Already the multiple exploratory drilling sites, of questionable legality, may have displaced sensitive wildlife and resulted in other adverse con-

sequences within the wilderness area. The continued degradation of the wilderness by ASARCO and U.S. Borax under the "watchful" eye of the Forest Service should be called into question by the American public.

Do we allow these activities to continue, in possible violation of law and nature, or do we respond on the side of the wilderness, calling a halt to these actions? It is crucial that we, through our representatives in Congress and through actions in the Federal Courts, take the necessary steps to bring this destructive, precedent-setting invasion of our last wilderness areas to a halt before the damage becomes complete and irreversible.

A dollar value can be put on timber and minerals, but not on a grizzly, bighorn sheep, mountain caribou, a wolf or a lake full of cutthroat trout. Equal consideration must be given to the importance of maintaining these species and their habitats as a part of our national forest and wilderness systems. We must continue keeping "the wild in wilderness." The integrity of our wilderness is presently being compromised, and we must all rise to the defense. These intrusions into the Cabinet Wilderness must not go unchallenged. We urge you to demonstrate your firm belief in wilderness protection by voicing your serious concern to your elected representatives, as well as the committees and individuals listed below. We urge that the Cabinet area continue to be protected as wilderness, that the Wilderness Act and Endangered Species Act not be compromised, and that the grizzly and other species be allowed to survive. We urge that the Cabinet Mountains Wilderness be withdrawn from availability for future mineral development. A wilderness area is a sacred place. Let the spirit of the Great Bear remain free for generations to come.

WHAT YOU CAN DO: •

Express your concern by writing to your U.S. Senators (U.S. Senate, Washington, D.C. 20510), and members of Congress (House of Representatives, Washington, D.C. 20515).

Write to: Robert A. Jantzen, Director, U.S. Fish and Wildlife Service, Washington, D.C., 20240. Urge him to implement strict standards under provisions of the Endangered Species Act to protect the threatened grizzly bear

in the Cabinet Mountains. And to: James F. Rathbun, Forest Supervisor, Kootenai National Forest, RR 3, Box 700, Libby, Montana 59923, to insist upon

strict compliance with the Endangered Species Act to protect the grizzly bear and the Wilderness Act to protect wilderness values in the Cabinet Mountains Wilderness; and request that you be given an opportunity to give input into the planning process for the proposed Great Northern Mountain Ski Resort.



ANGEL DUSTING GRIZZLIES

Last summer, a grizzly bear dragged a young man from his tent at Hebgen Lake near Yellowstone National Park, killed and ate him. Wildlife biologists, who knew this bear to be a particularly peaceful animal, were at first at a loss to explain the attack. Then it was discovered that the bear had been sedated at least 11 times with Sernvlan, which is the trade name for phencyclidine or, in drug lingo, "P.C.P." or "Angel Dust," and which is known to produce violent and unpredictable behavior in humans.

Typically, grizzly bears are solitary creatures, preferring to avoid all contact with humans. They are omnivorous and, since the development and logging of much of their habitat, have become garbage junkies.

In recent years, open-pit garbage dumps have been closed in or near grizzly habitat, and the bears have been forced into a "rehabilitation" program of redeveloping a taste for native foods and the savvy to find them. In the meantime, they frequently return to developed areas. where they are captured, tranquilized and then relocated deep in the back country. The process can be repeated regularly with "problem bears" that keep returning to garbage dumps.

Phencyclidine is a mind-altering

by Peggy Bond


drug that acts as a depressant on the central nervous system. By now, the newspapers have familiarized us with the frequently violent human reactions to this unpredictable drug. At times, it induces calm and euphoric feelings along with vivid hallucinations. But at other times, without warning, it fills users, or abusers, with irrational feelings of power, causing them to attack people of obviously superior strength, or to break their own bones while attemping such things as overturning cars or smashing brick walls. Angel dust has even been blamed for homicidal behavior.

In a 1978 study, the National Institute of Drug Abuse found that phencyclidine can induce "a psychotic state that is difficult to distinguish from schizophrenia. Many powerful alterations of perception and thought occur, including changes in body image, feelings of isolation and dependency, and a general slowing of mental pro-The Journal of the American Medical Association reports that the drug can produce permanent brain damage in humans. In his 1982 book. Drugs and Behavior. Fred Leavitt of California State University at Hayward wrote that phencyclidine is one of only two drugs that have been clearly shown to increase violence in humans.

The drug is also known to produce delayed reactions - or flashbacks - hours, weeks or even months after the effects seem to have worn off. In these episodes, users will suddenly feel threatened, and will lash out at the supposed threat with the same illusory feelings of omnipotence as when they were under the drug's influence.


Is the use of phencyclidine causing the grizzly bear to become a greater danger to itself and the American people? Most wildlife biologists discount the drug's mindaltering impact on grizzlies and have ruled it out as a factor in this summer's killing. But there has been no research on the effects of repeated doses of the drug on either grizzly bears or the many other mammals on which it is used. Certainly, the harmful effects of phencyclidine on humans are reason enough to curtail its use until biologists can prove that they are not creating a new breed of brain-damaged, erratic and highly dangerous grizzly bears, and contributing to the extinction of the finest symbol of America's wilderness spirit.

This article originally appeared in the New York Times. It is reprinted with permission of the author. Peggy Bond lives in Montana near Yellowstone Park.



But the fact is that a comprehensive survey has never been done. There may be many more. Let's protect them.

As a practical matter it will be difficult to designate wilderness in areas with large amounts of private land, with known mineral and energy resources, and numerous rangeland improvements. In the case of the Upper Owyhee we have a large, substantially natural contiguous block of public land without significant minerals or energy resources and where development has never done anything but impoverish the land and the pocketbook. One of the West's truly great wild rivers flows through it. It is a haven for wildlife. It is vast, wild and beautiful. Let's have the cour-



A Desert Rat WHAT YOU CAN DO

WRITE a letter to: Mr. Joe Zimmer **District Manager**

Bureau of Land Management 3948 Development Avenue Boise, ID 83705

SUPPORT the Earth First! proposal for a 3,434,000 acre Owyhee Wilderness. Write before May 30, 1984. Send copies of your letter to your Senators and Congressperson. If you live in Oregon, Nevada or Idaho, send a copy to your governor as well.

LOCAL EARTH FIRST! CONTACTS

AUSTRALIA John Seed Rainforest Information Centre POB 368, Lismore New South Wales 2480 Australia

JAPAN Rick Davis 612 Kyoto-shi, Fushimi-ku Fukakusa, Sanoyashiki-cho, 21

21-1 Tanaka-kata Kyoto, JAPAN (075) 643-2090

w ESTERN SOLOMON ISLANDS Vincent Vaguni and Job Dudley Tausinga Rainforest Information Centre POB 31 Munda Western Solomon 1

ALASKA Juneau – R. Farnell POB 1756 Juneau, AK 99802

ARIZONA Pablo Deserieto Box 40154 Tucson, AZ 85717 (602) 882-0830

CALIFORNIA - Bill Devall Arcata POB 21 Arcata, CA 95521 (707) 822-8136

Berkeley – Karen Pickett POB 83 Canyon, CA 94516 (415)548-2220(EcologyCenter) 376-7329 H

Chico – Mitch Wyss POB 1373 Chico, CA 95927 (916) 342-3078

Fresno – Michael Bordenave SAFE SAFE 3771 Circle Drive West Fresno, CA 93704

Marin County - Tim Jeffries 22 Claus Circle Fairfax, CA 94930 (415) 456-7433 Santa Barbara – Matt Buckmaster

6764 Sueno Apt. B Isla Vista, CA 93117 (805) 968-8812

San Diego – Linda Svendsen POB 2236 Leucadia, CA 92024 (619) 436-3927

San Francisco – Phillip Friedman 2300 Ortega St. San Francisco, CA 94122 (415) 665-0794

Turlock -Don Presley POB 1300 Turlock, CA 95381 (209) 634-8741

COLORADO Boulder – Richard Ling 1020 13th *K Boulder, CO 80302

Jeremy Kaplan 627 Walnut Sta 627 Walnut Street Boulder, CO 80302 (303) 449-6379

Denver – Nina Churchman 419 Pearl Denver, CO 80203 (303) 722-5030

Ft. Collins – Chris Johnson 1850 Laporte #B9 Ft. Collins, CO 80521 (303) 482-2382

Gunnison – Scotty Sidner 308 S. 12th St. 308 S. 12th St. Gunnison, CO 81230 (303) 641-2829

Telluride – Art Goodtimes Box 1008 Box 1008 Telluride, CO 81435 (303) 728-4301

CONNECTICUT Louisa Wilcox c/o Blair Whalers Point East Haven, CT 06512

DIST. OF COLUMBIA

Terry J. Harris 108 North Adams Street Rockville, MD 20850 (301) 762-1312

Lee Few 7610 Glenolden Pl Manassas, VA 22211 (703) 361-2239 FLORIDA

Ronnie Hawkins 10830 SW 85th Ct. Gainesville, FL 32601 (904) 495-9203

Tallahassee – Reed Noss 1735 Yearling Tr. Tallahassee, FL 32301 (904) 877-5099

Jacksonville Earth First! POB 37138 Jacksonville, FL 32236

GEORGIA Julia Heinz 214 Powell Street Atlanta, GA 30316 (404) 586-0787

IDAHO Boise – Paul Fritz **Boise – Paul F** Box 1772 Boise, ID 83701 (208) 384-9907

Bonner's Ferry – Jerry Pavia Box 912 Bonner's Ferry, ID 83805 (208) 267-5924 Box 912

Ketchum Patrick (PJ) McCarthy Box 1576 Box 1576 Ketchum, ID 83340 (208) 726-7228

Southeast - Rod Adams 87 Louella Blackfoot, ID 83221 (208) 785-2182

KANSAS Daniel Dancer Sleeping Beauty Ranch Oskaloosa, KS 66066 MAINE Brunswick – Gary Lawless 61 Maine Street Brunswick, ME 04011 (207) 729-5083

MARYLAND Leonard J. Kerpelman 2403 West Rogers Baltimore, MD 21209 (301) 367-8855

MISSOURI Sue Skidmore 1364 S. Plaza Springfield, MO 65804 (417) 882-2947

MONTANA Billings – Randall Gloege 343 North Rimroad Billings, MT 59102 (406) 256-0965

Bozeman – Mike Bond 16320 Cottonwood Bozeman, MT 59715 (406) 763-4507

Missoula – Barb Steele Rt 1 Box 44K St. Ignatius, MT 59865 (406) 745-3212 OR Bill Trussell POB 2135

POB 2135 Missoula, MT 59806 (406) 543-4948 NEBRASKA Jack Ellis Jack Ellis 2928 N 83rd *234 Omaha, NE 68134

(402) 571-5629NEW HAMPSHIRE **Bruce Thompson** 51 River Road Alstead, NH 03602 (603) 835-6575

NEW JERSEY Stacey Washko 59 Handy Street New Brunswick, NJ 08903 (201) 249-2561 NEW MEXICO

Roy Durfee POB 40219 Albuquerque, NM 87196 (505) 266-0464

Allison Brody 707½A 12th NW Albuquerque, NM 87102 (505) 243-0427

Santa Fe – Rue Christie Rt. 7 Box 127-C Sante Fe, NM 87501 (505) 988-4284

NEW YORK **Rochester – Gary B** 127 Vassar Rochester, NY 14607 (716) 461-0797

NORTH CAROLINA Asheville – Jay Gertz 120 High Valley Alexander, NC 28701

OHIO Kevin Everhart Antioch College Student Mail Room Yellow Springs, OH 45387

OREGON Eastern Oregon – Ric Bailey POB 605 Joseph, OR 97846

Eugene – Elizabeth Bennet c/o Survival Center EMU University of Oregon Eugene, OR 97403 (503) 686-4356/345-2392

Grants Pass – Steve Marsden 6166 Monument Drive Grants Pass, OR 97526 (503) 474-0259

PENNSYLVANIA Lewisburg – David Hafer POB 165 Lewisburg, PA 17837 (717) 523-3107

Page 6 **EARTH FIRST!** May 1, 1984

TENNESSEE Gordon M. Burghardt Department of Psychol University of Tennesse Knoxville, TN 37996 (615) 974-3300

TEXAS Dallas/Ft. Worth – Don McDowell 2640 Patricia Ln #201 Garland, TX 75041

UTAH Escalante – Robert Weed Box 348 Escalante, UT 84726

Logan – George Nickas 372 E. 500 N. Logan, UT 84321

Moab – Bob Phllips POB 381 Moab, UT 84532 (801) 259-8353

Salt Lake City – Spurs Jackson POB 26221 Salt Lake City, UT 84126 (801) 355-2154

VERMONT Linda Hay POB 32 Westmi

Westminster Station, VT 05159 (802) 722-3178 VIRGINIA Staunton – Alan Kinchlo Route 1, Box 54A Millboro, VA 24460

OR Robert Mueller Rt. 1 Box 250 Staunton, VA 24401 (703) 885-6983

WEST VIRGINIA J.R. Spruce Box 222-A RR 1 Ridgeley, WV 26753 (304) 738-2212

WISCONSIN Eco-Runners EF! **Tim Byers**

1109 B Fremont Stevens Pt, WI 54481 (715) 344-8237 **OR Cindy Minnick** (715) 344-7253

Madison – Bob Kaspar 305 North Sixth Street Madison, WI 53704 (608) 241-9426

Pembine - Coldfoot Creek oute 1 Route 1 Pembine, WI 54156 (715) 324-6422 Southeast – Meri Kuehn 113 Washington St. Iron Ridge, WI 53035 (414) 625-3816

WYOMING Jackson – Hiroshima Svendsen Box 2166 Jackson, WY 83001 (307) 733-4793

Sundance – Harry Longbaugh POB 1015 Sundance, WY 82729

EARTH FIRST! STATE WILDERNESS COORDINATORS The following people are coor-dinating the development of EF! wilderness proposals and com-ments to agencies in their re-spective states. If you'd like to coordinate wilderness studies for EF! in your state and com-ments to the BLM, Forest Serv-ice, etc., please let us know so inertists of the plass let us know so we can list you here. If you'd like to help with such studies and comments, contact the State Wil-derness Coordinator listed for your state.

ARIZONA Pablo Deserieto Box 40154 Tucson, AZ 85717 (602) 882-0830 **CALIFORNIA** Nancy Morton

Chico, CA 95926 (916) 343-6547 IDAHO

Howie Wolke Box 2348 Jackson, WY 83001 (307) 733-5343

MONTANA Howie Wolke **NEVADA Dave Foreman** 230 W 7th Ave Chico, CA 95926 (916) 343-6547

NEW MEXICO Karen Brown 500 Princeton SE Apt. 3 Albuquerque, NM 87106 (505) 277-5716 W

OREGON Ric Bailey POB 605 Joseph, OR 97846

UTAH Spurs Jackson Box 26221 Salt Lake City, UT 84126 (801) 355-2154

VERMONT Linda Hay POB 32 Westminster Station, VT 05159 (802) 722-3178 WASHINGTON Larry Monroe 5515 28th Ave NE Seattle, WA 98105 (206) 525-7352

WYOMING Howie Wolke



SPECIAL NOTE: This list is based on the forms sent out to previously listed local contacts in March. If you have been listed as a contact in the past and no longer are, it is because we did not receive your form. If you do still want to be listed as an EF! local contact, get in touch with the newspaper.

GRASSROOTS EARTH FIRST! – AN ATTEMPTED EXPLANATION

AN ALLEMPTED EXPLANATION The grassroots structure of Earth First! is partly that of a movement and partly that of a specific organization. It ranges from active, functioning Earth First! groups covering an entire state or region (such as New Mexico covering an entire state or region (such as New Mexico EF!, Florida EF!, San Francisco Bay Area EF! or Missoula EF!) to more or less affiliated groups (such as the Southern Utah Wilderness Association, Western Colorado State College Whitewater Club or Appalachian Survival). Some of these groups put out their own newsletters or regular mailings, some have meetings, all <u>do</u> things. There are also a number of areas where there is not an actual DET group, but where there is not an actual EF! group but where there is a local contact for EF!. There are others that fall somewhere in between. If you want to become locally active with Earth First!, contact the person listed for your area (this listing makes no effort at division of actual groups and contacts). If no one is listed for your area, and you would like to be a local contact or have a local EF! group listed, please send your name, address and phone number to Earth First!, 230 W 7th Ave., Chico, CA 95926.

COLORADO RECREATION DOLLARS by Jeremy Kaplan

According to Hunter and Amory Lovins, the major victories of the environmental movement will come not as a result of increased ecological awareness and aesthetic appreciation of the wilderness, but through simple economic reality. This approach has been adopted by the Colorado Mountain Club Conservation Committee in protecting natural ecosystems and geological features.

The Conservation Committee has prepared a report on the economic value of outdoor recreation in Colorado. The report details the annual expenditures of hunters, fishermen, skiers and whitewater boaters, and it enumerates the number of visitors to Colorado's National Parks, Forests, Monuments and Wilderness Areas, state parks, and the increase in number of climbers of the state's 54 peaks over 14,000 feet high. Combining outdoor recreation with tourism (and the urban environment of Denver is not what attracts visitors to the state), the annual expenditures amount to the second largest industry in Colorado, somewhere around \$4 billion

The report accompanies a resolution which has been introduced into the state legislature by Republican senator Les Fowler of Boulder. In the resolution, which has attracted co-sponsors in both the house and the senate, the state declares the protection of Colorado's natural recreational resources (the high peaks. National Parks, Forests, Monuments and Wilderness Areas. clean air, and wildlife and fish populations) to be of the highest priority. Federal, state and local planners and land managers are requested to implement this priority and protect the state's natural recreational resources.

The resolution is non-binding, which means that it is more of a general statement of policy rather than a recommendation for specific action. This should increase its chances of passage. With no specific

THE NATURAL WAY IN THE WILDERNESS

The University of the Wilderness offers a June Back to Nature Exploration for individuals and families. Trip members will spend a week roaming in the Southwestern canyonlands searching for and photographing Anasazi Indian rock carvings and paintings.

The backpack, clothes-optional trip is planned so that participants will enjoy not only the rock art, but also waterfalls, pools and wildflowers in bloom in a remote desert wilderness environment - and the spectacular rock formations bathed in the full moonlight of warm summer nights.

The exploration is sponsored by the National Naturist Society and the University of the Wilderness, a nonprofit adult environmental education and research organization that has been conducting wilderness field trips since 1973.

The group is limited to ten people, and the \$395 fee - actually a taxdeductible contribution to the University - includes transportation from a western Colorado meeting place, food and tents. For complete information, the organization requests a donation of \$1.00 for handling and postage. Address: Naturist Exploring, P.O. Box 845-R, Evergreen, CO 80439.

issues to stir up controversy, voting against the resolution would be like voting against apple pie. However, the information summarized in the report has already proved useful in a number of environmental issues of concern in the state. Copies of the report have been sent to every forest supervisor in Colorado and requests for it have come from the Wyoming Governor's Office and from private firms in Utah, Montana and Washington, D.C.

The state of Colorado is fortunate to have such a unique and valuable mountain environment and a rapidly growing outdoor recreation industry. Recognition of the economic value of the state's natural recreational resources as a long term sustainable gold mine and of outdoor recreation and tourism as a major industry are important steps toward protection of these resources. With the passage of the resolution, conservation organizations and the state tourism board will have added leverage in their dealings with the many diverse Federal, State and local land management agencies.

As of this writing, the resolution has been referred to the Colorado Senate Agriculture Committee. Copies of the report, entitled

"Colorado's natural recreational

resources: an unrecognized eco-

nomic asset," are available at cost

for \$2.00 from Anne Vickery, CMC

Conservation, 5255 Pennsylvania

WANTED - ROUND TRIP RIDE

FROM WISCONSIN TO THE

ROUND RIVER RENDEZVOUS

IN MONTANA FOR TWO PEO

PLE. SHARE EXPENSES &

DRIVING. PLEASE CONTACT

DOUG & ROXANA, RT. 2 BOX

EARTH FIRST! TESTIFIES

AT VIRGINIA

WILDERNESS HEARING

at a hearing conducted by Sen. John Warner on the Virginia Wilderness

bill in Staunton. This bill was intro-

duced by Reps. Jim Olin and Rick

Boucher and includes wilderness

areas totalling about 59,000 acres

in western Virginia. Earth First!

requested far greater acreage and

pointed out in detail how the Fred-

dies have been roading and clear-

cutting RARE II areas in Virginia.

Your correspondent couldn't be-

lieve his ears when the president of

the Virginia Wilderness Committee

actually boasted that Virginia was

the only state where there was

complete accord between conser-

vationists and the Forest Service

on wilderness recommendations!

However, there was strong support

from the crowd of over a hundred

CANYONLANDS NUKE

DUMP ALERT

area of southwestern Utah is still

being considered as a potential site

for a high-level nuclear waste dump.

But, now, the Department of Energy

says they plan to do no major field

work in Utah before spring of 1986;

and then, only if they choose Utah

as their primary salt site. So, it looks

like the pressure is down for a while.

But, we'll still keep our ears to the

ground and let you know of any

developments.

The Canyonlands National Park

- R.F. Mueller

for more wilderness.

On March 17, Earth First! testified

338, WITHEE, WI 54498.

Ave., Boulder, CO 80303.

LAST STAND FOR THE LAST STAND BLOCKADE PLANNED FOR MIDDLE SANTIAM

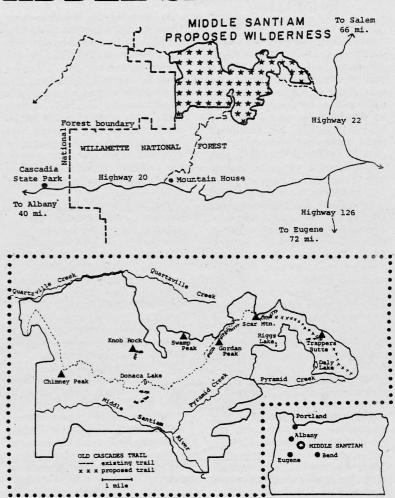
by Marcy Willow

It is Springtime; fairy slippers are emerging from the melting snow and the timber industry's fancy turns to wilderness. Particularly, in western Oregon, to the Middle Santiam.

One year ago, Oregon Earth First! was blockading the Kalmiopsis big trees. Now they are putting their bodies on the line for the Middle Santiam. There is no place in the world like it. Rare species of wildlife live in this unique concentration of Douglas fir forest. It is the second largest biomass in the world. It is home of the cougar, the eagle, black bear and bighorn (to name a few). The trees are eight feet around, three hundred feet tall, and up to seven hundred years old. The longest stretch of wild, unroaded river in western Oregon runs through it.

The timber industry is frothing at the mouth over this one. And Senator Mark O. Hatfield has given the thumbs-down signal on it. He has deleted it from his "wilderness" bill. (Even the earlier House bill, HR 1149, chopped it from 26,000 acres to 19,000 acres to accomodate timber sales). The aftermath of this criminal act (which has already begun) would be the barren unstable soils crumbling into the dying river.

Earth First! and local citizens are drawing a line between the Middle Santiam wilderness and the chainsaws. A blockade is being prepared now to stop the logging already in progress. If you can help on the blockade contact: Liza – 929-6073, Marybeth – 687-2304, Leo – 456-2891, Dan – 754-3573, or Don – 456-4481. The cougar would rather see blockaders than bulldozers.



HATFIELD PUSHES WILDERNESS DESTRUCTION BILL

As expected, Senator Mark Hatfield (R-Louisiana Pacific) has introduced a poor excuse for an Oregon Wildernes Bill into the U.S. Senate in response both to House Bill 1149 (1.2 million acres) passed a year ago, and the RARE II lawsuit filed by the Oregon Natural Resources Council last December.

Hatfield's bill would designate 740,000 acres of wilderness, and adds 192,000 acres of worthless "special management areas." (As most of us are aware, the Forest Service treats these so-called compromise designations like a sneaky glutton treats sweets: They're more fun to eat because you're not really supposed to.)

Hatfield has done some minor rebuilding of his infamous wilderness demolition bill of 1979, which called for 506,000 acres of wilderness accompanied by hard release language. For example, he has withdrawn his support for the Coleman Rim proposal, and replaced it with Deadhorse Rim which is slightly larger acreage-wise, but is higher elevation with less timber production potential.

Upon further examination, we find that the Hatfield bill fails to include the Middle Santiam, Red Buttes, Grassy Knob and Wassen Creek proposals, the only areas in the House bill with expansive stands of coniferous old growth forest. He has also adjusted the boundaries of six other House protected areas to eliminate their lower elevation old growth components from protection.

Another low blow in the Hatfield

bill is his inclusion of 22,000 acres of non-forested RARE II recommended wilderness in the Hells Canyon National Recreation Area. If this is included in the final Oregon bill, it will put a damper on the highly anticipated Hells Canyon Wilderness legislation which many conservationists plan to pursue in conjunction with Senator Bob Packwood immediately after an Oregon bill is passed. That hoped for acreage is ten times Hatfield's offering.

Hatfield's crafty manuevering in his new bill reaffirms the fact that he is concerned only with designating as small an amount of wilderness as possible on nontimber-productive land solely as a vehicle to obtain the release of the balance of Oregon's roadless areas to the chainsaw.

But despite the lack of credibility of Hatfield's bill, the political reaction has been frighteningly responsive. There is little worry that conservation-oriented Congressman Jim Weaver will be buffaloed, which is encouraging considering his influence on key House committees. But Weaver must be informed that the House bill he supports is shockingly inadequate. It is rumored that his co-sponsors on the House bill, Democratic Reps. Les AuCoin and Ron Wyden are wavering. AuCoin may attempt to strike a compromise with Hatfield. since Hatfield, to AuCoin's dismay, included the Drift Creek proposal in the Senate bill, which is the only roadless area in AuCoin's district. Wyden's concern is honest and true, but his participation has been light.

by Ric Bailey

AuCoin has traditionally shown relatively little concern for wilderness. He jumped on the Oregon bill bandwagon when the RARE II lawsuit threat began to take on some teeth. But when Weaver and public lands subcommittee chair John Seiberling (D-Ohio) were adding acreage to the House bill during mark up, AuCoin threatened to withdraw his support for the bill if an acreage cap was not observed. AuCoin also had the audacity to vote against the original House version of the Endangered American Wilderness Act back in '77.

On the Senate side, Oregon's other Republican Senator, Bob Packwood, who has shown more concern for wilderness than Hatfield in the past, has chosen to sit on his hands.

The national conservation groups have been using words like "progress" and "workable" in reponse to the Hatfield proposal, as they whine for a wilderness bill like a herd of caged poodles. The Oregon Natural Resources Council has sent lobbyists to Washington D.C. but is not taking as strong a position as one would hope and expect. There has been dangerous talk of "getting the best compromise possible between the House and Senate bills." ONRC has proposed a 1.2 million acre compromise to Hatfield.

Taking all of this into consideration, the situation is grave and swift action is needed to prevent the loss of the greatest opportunity that has arisen to protect a significant amount of forest wilderness in Oregon, and to prevent Senator Hatfield from giving the Forest Service a blank check to sell out the remnants of Oregon's forest wilderness to the timber beasts like throwing scraps to an already overstuffed dog.

Oregon Earth First! activists are mounting an intensive lobbying effort to attempt to convince the Oregon House delegation to take a hard line approach in dealing with Hatfield, to use the fulcrum of the RARE II lawsuit to take the offensive and to add wilderness to the House bill.

Hatfield knows that the timber industry does not want to see all Oregon Roadless Areas closed off by the lawsuit for an indefinite period of time, as evidenced by his adding of acreage in his new bill. They (Hatfield Industry) must be made to negotiate on conservationists' terms.

WHAT YOU CAN DO

Those of us who are dedicated to the cause of preservation of forest ecosystems and establishing reasonable wilderness preserves, and have worked toward this cause must decide what we really want to show for our efforts, and what semblance of a natural environment will survive in the state of Oregon. The fate of many of the most magnificent virgin old growth forests left in America is at stake. Your letter to the Oregon House delegation can indeed make a difference. If most of the people who have read this article spent the 20 minutes and pocket change it takes to contact them, it would have to make at least a few thousand acres difference in the final bill.

Isn't your time worth a few thousand acres of rich, virgin old growth rain forest?

Each House member (Jim Weaver, Ron Wyden, Les AuCoin) can be contacted at: House Office Building, Washington, D.C. 20515. You might also call them at (202) 224-3121.

They need to be made aware that the 6.9 million acre Earth First! Oregon proposal is strongly supported (see EF! Sept. 23, 1983 for details) and that the public realizes that no compromise between the House and Senate bills could be considered anything more than a sellout to special interests. And you might mention that those who care about conservation should at long last take a hard line against any attempts to prevent the inclusion of old growth forest into the wilderness system.

Hatfield is also susceptible to public pressure. Drop him a line at: Senate Office Building, Washington, D.C. 20510. Also contact Sen. Bob Packwood. Ask him to take a more active role on this important issue.

Hatfield's bill has not yet been reviewed by the Senate Agriculture Committee, which is necessary before a floor vote is taken. There is still time to act before Hatfield's atrocious bill passes the Senate, and lands in a House-Senate conference committee. The more fighting we do with our pens today, the less we'll have to do with our bodies tomorrow.

Page 7 EARTH FIRST!

ST! May 1, 1984

EARTH FIRST! PROPOSES 6 MILLION ACRES NATIONAL FOREST WILDERNESS IN ARIZONA

and Pablo Desierto

Humankind has achieved almost total mastery over the planet Earth during the past 200 years. While a part of this effort was meant for general human welfare, the greater part has been the pursuit of power for its own sake. As a result, the human population has multiplied many times over, and population growth, industrial expansion and the destruction of the ecosystem now threaten the basis of every form of life, including the human.

We in Earth First!, believing that life – all life – is sacred, urge therefore that the non-industrialized or natural world (also known as "wilderness") be preserved, extended and protected from further human aggrandizement.

We advocate this admittedly radical moral position for two principal reasons: (1) because the wilderness, the natural world, other living creatures and other forms of being (rock, earth, air, water, mountains, plains, clouds, rivers) – in sum, the Earth – have the natural right to continue their existence and evolution free of industrial man's interference, manipulation, exploitation and domination; and (2) because the moral, spiritual, intellectual, emotional, physical and material wellbeing of humankind itself depends upon the health of wilderness, of nature, of the Earth as a whole.

We are consequently obliged to limit and lessen our human numbers (by natural attrition and by humane means of population control) to a rational, sustainable level and to reduce our material demands upon the world around us to a point that no longer endangers the continuity of other species and our own.

Our program begins at home – in our own lives, in our own community, in our own beloved state of Arizona. As the first small step toward a sane and healthy civilization, we make the following recommendations for the protection and enlargement of Arizona wilderness areas:

NEVAD

In studying the Roadless Area Review and Evaluation (RARE) process in Arizona's national forests, we found it useful to invert the process and develop a Roaded Area Review and Evaluation. The Earth First! wilderness proposal is a combination of presently roadless areas with areas that should be made roadless in the future. Our study has centered on the question of which roads and what human uses should remain, rather than merely saving a portion of presently roadless areas.

The wilderness proposals of the Arizona congressional delegation and the Arizona Wilderness Coalition are actually wilderness reduction proposals, since they would give congressional protection to only a small part of our present de facto wilderness, while opening the remainder(or most of it) to conventional forms of industrial exploitation. In light of the basic philosophy of Earth First!, this is not satisfactory; we propose to expand, not further reduce, the actual wild areas of Arizona, beginning with our national forests but not limited to them.

We advocate the creation of what we call an "eco-preserve" system that includes not only our national forests but also much of the adjoining state and federal lands now under the management of the Bureau of Land Management, the National Park Service and the Fish and Wildlife Service. We are also suggesting the inclusion of parts of certain Indian reservations, contingent upon approval and shared management by the concerned tribes.

The Earth First! proposal for Arizona's national forests is then only a preliminary building block for the desired system of area-wide ecological preserves. Earth First! suggests a total of just more than 6 million acres of forest lands as the desirable minimum, as opposed to the miserly 750,000 acres proposed by Arizona Congressmen Morris Udall, and the uTAH

JEW

larger, but paltry, 1.8 million acres requested by Arizona's conservative coalition of respectable conservation organizations (Sierra Club, Audubon, Wilderness Society, etc.).

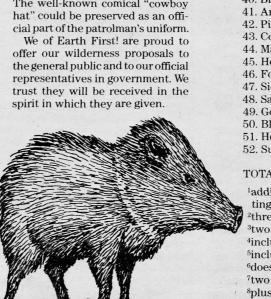
Added to a proper and necessary national forest wilderness, our Earth First! proposals for ecosystem preserves would lead to an overall total of 30 million acres to be protected as wilderness in Arizona, or only about 40 percent of the state's land surface. Ideally, a compromise between industrial growth and wilderness preservation should be settled on a 50/50 basis; that is, half of the land to be set aside primarily for human use, and the other half preserved for the needs of other living creatures.

As a gesture of good will, however, and until the human population of Arizona is gradually reduced to a number that the land can decently support (probably 500,000 and no more) we in Earth First! are willing to lean over backward in the effort to be fair and reasonable, trusting that other interested parties will follow our example.

This is the Earth First! proposal in broad outline. We wish to add, though, that it is not sufficient that a 30 million-acre eco-preserve system be established; it is equally necessary that, once set up, the system be managed, or better yet, be allowed to manage itself, in ways that support rather than erode the diversity, freedom and long-term health of the whole. By this, we mean that incompatible uses of the wilderness, such as mining, helicopter traffic, fencing, water storage facilities, and stock grazing be phased out with all due deliberate speed. (Eat more venison.)

The beef industry, chief offender here, has had a free ride upon the public lands for more than a century; the infestation of our deserts, canyons, forests and plains by domestic cattle has been and remains a plague upon the land. (Eat less beef.)

The time has come to terminate the offense. If this creates an unemployment problem among cattle herders, we suggest these "cowboys" (as they are often called) be hired as mounted rangers to patrol the boundaries of the eco-preserves. The well-known comical "cowboy hat" could be preserved as an official part of the patrolman's uniform.



-	D1	Y	
	T I	P.	
	L		
	Mark Ch	1 84	

EARTH FIRST! ARIZONA NATIONAL FOREST PROPOSAL

Name of Area National Forest Acreage			
		Acreage	
1. Catalina-Rincon	Coronado	230,8001	
2. Atascosa-Tumacacori	Coronado	$126,940^2$	
3. Mt. Wrightson	Coronado	105,600	
4. Huachuca-Canelo Hills	Coronado	84,4733	
5. Whetstones	Coronado	44,800	
6. Dragoons	Coronado	40,960	
7. Winchesters	Coronado	20,000	
8. Galiuro Additions	Coronado	84,400	
9. Santa Theresas	Coronado	76,8004	
10. Mt. Graham	Coronado	$192,000^3$	
11. Chiricahua Additions	Coronado	220,1404	
12. Peloncillos	Coronado	106,88045	
13. Bear Wallow-Painted Bluffs	Apache-Sitgreaves	183,680	
14. Blue Range	Apache-Sitgreaves	$448,000^{6}$	
15. Hells Hole	Apache-Sitgreaves	$15,040^{6}$	
16. Campbell Blue-Centerfire	Apache-Sitgreaves	35,200	
17. Mother Hubbard	Apache-Sitgreaves	$10,240^{6}$	
18. San Francisco Peaks	Coconino	32,640	
19. Strawberry Crater	Coconino	35,840	
20. Red Rock-Secret Mountain	Coconiño	83,200	
21. House Mountain	Coconino	35,200	
22. Rattlesnake	Coconino	48,280	
23. Wet Beaver-West Clear Creek	Coconino	209,2807	
24. Hackberry MtFossil Creek	Coconino	83,2007	
25. Jacks Canyon	Coconino	$35,200^{3}$	
26. Padre Canyon	Coconino	24,320	
27. East Clear Creek-Barbershop	Coconino	49,280	
28. Kendrick Mountain	Kaibab/Coconino	61,440	
29. Burro-Willis Canyons	Kaibab	74,8808	
30. Kanab Creek	Kaibab	$231,680^9$	
31. Saddle MtBig Ridge	Kaibab	188,16010	
32. Coconino Rim	Kaibab	121,881	
33. Sycamore Canyon Additions	Kaibab/Prescott/		
	Coconino	29,440	
34. Hell Canyon	Kaibab/Prescott	110,080	
35. Bradshaw Mountains	Prescott	261,760	
36. Porter Mountain	Prescott	35,840	
37. Juniper-Sheridan-Granite Mts.	Prescott	353,28011	
38. Fritsche	Prescott	55,040	
39. Muldoon-Woodchute	Prescott	108,800	
40. Black Canyon-Grief Hill	Prescott	38,400	
41. Arnold Mesa	Prescott	69,120	
42. Pine Mountain Additions	Tonto/Prescott	60,800	
43. Cooks Mesa-New River Mesa	Tonto	147,840	
44. Mazatzal Additions	Tonto	257,920	
45. Hells Hole-Salome	Tonto	364,800	
46. Four Peaks-Boulder	Tonto	231,520	
47. Sierra Ancha Additions	Tonto	115,840	
48. Salt River	Tonto	142,720	
49. Goldfields	Tonto	21,120	
50. Black Cross	Tonto	6,290	
51. Horse Mesa	Tonto	10,450	
52. Superstition Additions	Tonto	161,920	
Sa. Superstation rutations		101,010	

TOTAL: 6,066,134 acres

¹additions to Pusch Ridge & Saguaro NM Wildernesses in four continguous units
²three contiguous units
³two units
⁴includes contiguous BLM acreage
⁵includes acreage in New Mexico
⁶does not include contiguous acreage in New Mexico
⁷two units separated by powerline
⁸plus 26,880 acres BLM land
⁹plus 80,640 acres BLM land
¹⁰plus 35,200 acres BLM land

¹¹includes 100 sections of checkerboard private lands

NATIONAL FORESTS

PROPOSED AND WILDERNESS

PHOENIX

BREAKING GROUND AND THE PUBLIC TRUST IN THE ARCTIC NATIONAL WILDLIFE REFUGE

by Clod Funnstonn

Spring is a magical time in the Far North and nowhere is it more wonderful than in the Arctic National Wildlife Refuge (ANWR). It is a time when winter clutches the land until the last possible moment then everything changes overnight. Warm air flows over the Brooks Range, rapidly melting the snowpack. Swollen streams and rivers race to the Arctic Ocean. Flooded lagoons and river deltas host myraids of migratory waterfowl on their return to nesting areas in the north. They are joined by hundreds of thousands of shorebirds and passerines. The tundra rings with a continual din of territorial proclamations by male birds. Female caribou of the Porcupine River herd culminate their epic migration across snow fields, icechoked rivers and mountains, and seek out snow-free patches of tussock tundra on the north slope of the refuge to give birth to their calves

This spring when the snow melts and the traditional migrants return to the coastal plain of ANWR something will be different. The previously unblemished tundra (the last remaining area of its kind in the U.S.), a tapestry of blended plant communities draping the landscape, has been slashed from horizon to horizon. Seismic lines, bulldozer trails, tracks from trailer sleds, dynamite sleds, and other oil and gas exploration equipment have left essentially indelible scars on America's wildest wilderness. No one can erase them. No one knows for sure how long the scars will remain visible. Experts say that the damage varies from site to site and recovery will likewise vary. They indicate, however, that recovery will take longer than 10 years and that in many sites the damage will remain visible for over 100 years. The northern tundra is a sensitive land with short growing seasons, slow nutrient recycling and is underlaid with

permafrost. When the protective vegetation is removed, a thawing of the permafrost called "thermo karsting" occurs. In areas rich in fine soil and ice, there can be severe slumping of soils and erosion into mud ditches. It is uncertain at this time how extensive the erosion will be in the recently scarred refuge.

But how did this happen? How was such a tragedy allowed to happen? Isn't this area part of the National Wildlife Refuge System, managed and protected by the U.S. Fish and Wildlife Service?

The stage was set sometime ago. Ever since oil was found at Prudhoe Bay 60 miles west of the refuge, oil companies have coveted the opportunity to explore in ANWR. During the intense debate of the Alaska Lands legislation in the late 1970's the oil lobby was successful in procuring a "foot in the door" via Section 1002 of the Act. That section required a resource assessment of the coastal plain of ANWR. It also authorized a limited oil and gas exploration program to be conducted according to guidelines designed to assure that significant adverse effects on fish and wildlife habitat and other resources be avoided. The intent of Congress was clear that the exploration be conducted with the highest standards of environmental protection. It soon became obvious that the intent of Congress was not the intent of the Reagan Administration. In March, 1981, Interior Secretary Jim Watt issued an order which placed the U.S. Geological Survey in charge of developing exploration regulations and implementation of programs on the refuge. Alaskan conservation groups sued Watt and won, restoring the Fish and Wildlife Service as steward of the Arctic Refuge. Although the correct agency was back in charge, Watt remained its boss. Watt's Deputy Under-Secretary, Bill Horn, directed the production of pro-industry oriented exploration regulations. Throughout the public process.



Note the unbladed 20 year old 'dozer trail left of the "G."



Bladed trail paralleling the Canning River. Sadlerachet Mts on left.

conservationists, local residents, scientists, recreationists and concerned citizens stressed that it was imperative that the regulations specify techniques and procedures that would be least-damaging to the sensitive Arctic terrain and wildlife. Experience has shown that seismic operations using bulldozers and associated equipment for access across the surface would cause unacceptable, significant damage to aesthetic and wilderness values.

Instead, conservationists and others recommended the seasonal use of advanced technologies which are transported over the land by helicopter. Such programs have worked successfully on the Kenai NWR and in other locations in Alaska and the lower 48 states. The testimony of conservationists was not heeded and regulations allowing bulldozer programs were approved. The Fish and Wildlife Service assured, however, that surface vehicles (bulldozers) would only be allowed to operate when and where the ground and vegetation were protected by adequate snow cover. This determination was made by FWS knowing full well that the area of ANWR to be explored was prone to light, uneven snow cover conditions. With regulations in place, FWS accepted plans from industry in mid-July, 1983, and later approved a plan submitted by Geophysical Services Inc. (GSI). It's ironic that this is the company that used bulldozers to carve its initials in the tundra at the western border of the refuge in the early '60's. (The scars are clearly legible to this day. See photos.)

Little snow fell on the arctic coastal plain in the fall and winter of 1983. It was an abnormal year for snow conditions – the lightest anyone could remember. ANWR staff alerted their superiors to a potential problem in November 1983, as GSI was making final preparations for exploration in the refuge. On January 6, 1984, FWS personnel sur-

veyed snow cover and found it to be inadequate to prevent significant damage from GSI's bulldozers and other vehicles. Refuge Manager Glen Elison received recommendations by field personnel to not authorize exploration activities in the refuge until snow conditions improved to an adequate level. After apparently consulting with his superiors, Elison gave the green light to GSI. Work was initially directed to a small area of the refuge where snow conditions were slightly better than elsewhere. Soon the operations moved out of this area and proceeded into areas where the snow layer was insufficient to protect vegetation and soil. This was essentially what FWS previously had assured would not be allowed. FWS field monitors were instructed that they could not suspend operations until after significant damage had occurred. The "catch-22" was that officials of FWS would not define what constituted significant damage.

And so as time passed and the bulldozers rolled over the exposed tundra, many long-lasting trails were etched across a previously unmarked Arctic wilderness. Such desecration was once likened by Senator Ted Stevens (R-Alaska, when referring to a proposed gas pipeline to be built across the Arctic National Wildlife Refuge) to "taking a razor blade to the Mona Lisa." The pipeline Senator Stevens was concerned about has not been built, but this winter, the FWS allowed multiple desecrations with many slashes across the masterpiece. They broke the ground and the public trust in one fell blow.





Page 9

EARTH FIRST! May 1, 1984

During the mid-1970's, the farmers of Minnesota rose in near-rebullion against the condemnation of their lands for rights-of-way for a giant powerline. This was probably the largest and most sustained militant environmental protest in the history of the United States, but its story is little told and shrouded in the cold mist of the North Country. The following is a first-hand report from an Earth Firstler who took part in the Bolt Weevil Rebellion.

In late 1969, the nation's major utilities began what was perceived to be their final rape of America. Major power pools were formed among regional utilities to buy and sell electricity and to fleece smaller utilities.

In 1972, northern utility companies met in Minneapolis and conceived the idea of mine-mouth lignite coal power plants in the region with the wholesale shipping of power via huge direct current powerlines crosscountry. They agreed to finance the entire mining operation for Falkirk Mining Company, a wholly-owned subsidiary of North American Coal Company which was created especially for the project.

The project fell on the shoulders of two regional power co-ops, United Power Association and Co-Operative Power Association. They planned to run a \pm 400 kilovolt DC line from Underwood, North Dakota, to Delano, Minnesota. The line was to have 180-foot tall steel towers, four to the mile, with braided conductors 1½ inches in diameter strung from glass insulators.

Typical of most utilities, UPA-CPA failed to notify the affected public until July 10, 1974, when they placed a small notice in the Herman Review of Herman. Minnesota. whose editor chose to make it into a headline article. Farmers quickly came alive with much vigor. Dubbing the line an "aerial sewer," small protest groups sprung up and tried to stop the line through the local county boards. CPA-UPA responded with blackmail: If the permits were denied or construction delayed, the co-ops would have no choice but to ask the State Public Service Commission for interruptible service for the farmers. The farmers, needless to say, were pissed off by this heavy-handed tactic.

A series of legal and regulatory battles that were stacked against the farmers followed. Frustration with this process served to incite the protest further. The situation steadily deteriorated until the farmers had no choice but to go into their fields and stop the powerline with their bodies and monkeywrenches.

The following is a rough chronology of what happened to protest the line from its beginning until 1979 when the protest approached a state of dormancy, of waiting and watching until such time that it would be appropriate to "ride again." In this chronology I am including only items of protest and the dirty tricks of the authorities.

June 1972 UPA-CPA met with REA to discuss feasibility of the line.

Nov. 1972 Burns and McDonnell of Kansas City, MO, were hired for the feasibility study.

June 1973 The Mid-continent Area Reliability Co-ordination Agreement Council approved the Page 10 EARTH FIRST!

BOLT WEEVILS

CU project transmission proposal. July 1973 Burns and McDonnell

completed the feasibility study. Sept. 1973 Commonwealth Assoc. completed the environmental analysis for the powerline.

Nov. 1973 UPA-CPA formally applied for an REA loan.

Nov. 1973 Black and Veatch of Kansas City, MO, was elected to be the consulting engineer for design and construction.

Feb. 1974 CU loan application was approved by the REA.

March 1974 Contract for two turbine generators was awarded, \$27,700,000.00, and two steam generators were awarded, \$76,-000,000.00.

May 1974 Contract for HVDC terminals was awarded, \$54,000,-000.00.

May 1974 UPA-COA applied for county board license in Pope County.

June 1974 Site for Dickenson substation was acquired. Public was first notified about the powerline. County board officials were investigated by the utilities.

July 1974 Site for Coal Creek generating station was acquired.

Oct. 1974 Coal agreement was signed with North American Coal Company, creating Falkirk Mining Co.

Feb. 1975 Contract for structural steel was acquired, \$23,800,000.00.

April 1975 Application was submitted to the Environmental Quality Board for corridor designation.

May 1975 Construction was started on plant. Contract was awarded for the towers, \$12,400,000.00.

May 1975-June 1976 Local groups organized and fought within the system.

6/8/76 A Stearns County farmer stopped surveying by driving over a tripod and running into a truck with his tractor. He was arrested.

9/30/76 Meeker County utility thugs beat up protesters. Several were hospitalized (one would never walk again). One 71-year-old farmer was arrested for pulling a worker off a protester.

Nov. 1976 "Constitution Hill" Farmers stopped surveying dead during five days of non-violent protest. On the first day farmers drove farm trucks in the way of surveyors. One would move to avoid arrest, another would move and take his place. The next day was "chainsaw day." (Running chainsaws create too much static in walkie-talkies. Surveyors could see, but not hear each other.) The next day farmers received permission from the town board to repair the town road. When surveyors arrived, farmers already had the road blocked off and torn up. Next, two weeks later, surveyors were stopped by farmers marching in a ring in front of tripods, again not standing long enough to be read the restraining order against protesting then in effect. The sheriff tried to read the order by loudspeaker, but the farmers were singing too loudly to hear the order. From this point on, things kept disappearing: stakes, trucks, steel, bulldozers, etc.... Some stakes were moved just enough so that when the foundations were poured they had to be jack-hammered out and re-poured.

12/7/76 The Pope County sheriff asked for the national guard to be called in. The request was denied.

10/26/77 The crews attempted to drill foundation holes in Traverse County on the North Dakota border. Farmers took a large tractor with a rock hook and surrounded the drilling rig with boulders up to 4 feet in diameter. Farmers blocked access roads to a temporary cement plant with semi-trailer trucks.

10/26/77 The utilities responded with a temporary restraining order against protesting and a \$500,-000.00 lawsuit against seven farmers. This put an immediate damper on protesting. One good thing did come out of this. From this point on protesters did not single out leaders. During busy times, as many as 400-500 protestors would appear at the Lowry Town Hall. Whoever wished to say something would get up and do so. This was the first contact a lot of the farmers had with consensus decision-making and with women being equal to men as leaders. These were lessons that were learned well.

11/17/77 Farmers on horseback stopped surveying.

11/22/77 Six protesters from Minneapolis were arrested for obstructing surveyors. This was the farmers' first contact with committed "city hippies" and was the beginning of a firm alliance between left-leaning non-violent urban folk and right-wing rural farmers. Soon everyone (almost) got along well. Lessons were learned on both sides, and the liberals became nervous.

12/8/77 Farmers counter-sued CPA-UPA for \$5 million. This suit was never settled.

12/15/77 Three farmers were arrested in an assembly yard.

1/4/78 Mass non-violent arrests started. Ten protesters, including a woman that would later run for governor of Minnesota, were arrested for blocking surveyors.

1/6/78 Protestors partially dismantled a tower base. Towers were assembled in the following manner: Foundation holes were dug, re-rod cages were placed in holes, cement was poured, base steel embedded in concrete, bottom 40' of steel put-up. Tops of towers were assembled in yards and lifted to the bases by huge helicopters and bolted together. Wires were strung and insulators put in place. At each point of construction towers were struck by different forms of what became known as "bolt weevils."

During the digging stage, holes were filled with dirt, bent steel, rocks, dead carp, and most everything else. Some protesters even tried occupying the holes (this brand of lunacy was thankfully short-lived). Cages were damaged in various ways: run over, hacksawed, bent, etc.... Base steel was moved around while concrete was setting and steel parts from different tower types were interchanged. This led to great fun when the rest of the parts didn't fit together properly. When this happened, the concrete had to be jack-hammered and cleaned out by hand. This ususally took two days per hole. Sometimes when workers had removed concrete down to the necessary level and were ready for another pour, the re-rod cages were sawed off, making workers chip out another 6' of concrete. Steel from the bases was often blown away by the strong western winds we had that year. When "day trashing" was in vogue, whole sections of tower bottoms would disappear. Many farmers in west-central Minnesota now have bench presses and other implements and repairs made from suspicious looking steel. Tower tops were sometimes run over by cranes needed to assemble them. Tower tops often broke the windows of cranes. Conducting cables and insulators suffered greatly during hunting season. During one night, three and one-half miles of towers lost every one of their insulators. One quarter mile stretch of line was so frayed that it had to be replaced.

1/7/78 215 state troopers were called into Pope County to "restore" order. This was the largest mobilization of troopers in Minnesota's history.

history. 1/8/78 The media and state troopers all feared violence would erupt. Protesters diffused the situation by giving troopers flowers, cookies and coffee. (National media left the area after this day, they wanted blood, I guess.)

1/10/78 4-5 gallons of water were poured down the exhaust pipe of a bulldozer. 1/11/78 8 more farmers were


1/11/78 8 more farmers were arrested, including a farmer and his wife who asked surveyors working on their land for identification.

1/14/78 The Pope County prosecuter quit over the protest issue, no one could be found in the county to take his place.

1/16/78 14 farmers were arrested, eight of them while protesters formed a moving circle in front of two surveyors. Thirty troopers tried to move the circle. One trooper was quoted as saying, "Next time we get you guys on the ground, you're not getting up." Several protesters ended up in the hospital.

1/18/78 A protester arrested on Jan. 11 ended a 6-day hunger strike after a 45-minute talk with the governor.

1/23/78 Protesters held a rally at the state capital. During this rally, protesters burned copies of the \$500,000.00 lawsuit and the temporary restraining order placed on them. They also occupied the captal building overnight.



2/8/78 Three construction workers were arrested in Traverse County for possession of dope and illegal guns. They were released on \$500.00 bonds and promplty disappeared.

2/8/78 Protesters held a trap shoot near the line.

2/11/78 Protesters were broken up by a flying wedge of troopers while linking arms to stop trucks from leaving a cement plant. Trucks forced their way out and nearly ran over the protesters. Three protesters were arrested, two of them ended up in the hospital. One was kicked in the head and ribs by troopers. This incident was filmed by a protester. The film was nearly confiscated by the courts when used for evidence.

Feb.-March 1978 Many protesters during this period of protest were held for bail of up to \$2,000.00.

Feb. 13-15 These days were truly our days of rage. We were frustrated and upset by violence brought against us by the state. The temperature during the last two months had been below zero most of the time, sometimes as low as -25°. People were arrested for driving too slow and for parking next to police cars. People were pulled out of their moving cars and arrested. We were living in a police state. People were arrested one day and crews worked on their land the next, while they were still in jail. Airplanes and 'copters were always in the air buzzing us and scaring cattle. So on the 13th several farmers armed with clubs got in a manure spreader and forced troopers and workers off several farms. The next day troopers used mace on protesters. The day after this the farmers used their own chemicals. A tank of anhydrous ammonia was released on 120 troopers, 75 of which were in riot gear. During the 14th and 15th the troopers brought out howitzers which were set up pointing in at the farmers.

This near-violence frightened many of the protesters. We started to discuss non-violence and the name of Martin Luther King, Jr., was brought up. A sign in the Lowry town hall said, "Martin Luther King was arrested 126 times. We also have a dream, No Powerline."

Feb. 20-21 This turned the tide away from violence. During these two days, 21 protesters were arrested using non-violent tactics. We lay down in front of cement trucks, blocked construction with sit-down demonstrations and otherwise kept the peace.

3/2/78 On this day one of the most humorous series of arrests took place. Six farmers, one whose head was covered with a bucket, linked arms and, in front of a cheering crowd, backed into a manure spreader unloading pigshit. Covered with shit and still linking arms, they sat down in front of a worksite. Troopers had quite a time deciding who should do the arresting and how to transport the "criminals" to jail.

3/5/78 A rally and march for justice was held. 8,500 people followed a funeral procession to a rally site west of Lowry where justice was buried.

3/15/78 Protesters tied yellow ribbons around towers since we had dubbed them Minnesota's new state tree. This was done again later in the protest by our "tower climbers" and "tree roosters." Also on this day the utilities offered a \$50,000.00 reward for the arrest of vandals.

4/3/78 Trashing during the day

began. With spring mud as our ally we waded into knee-deep mud and the towers just flew apart. The UPA-CPA officers were surprised to see their precious powerline taken down in front of their eyes during the 6:00 p.m. news. Serious trashing days filled all of this spring. Cranes, bulldozers, trucks and towers were fair game during this period. Ned Ludd's presence was felt. Storage yards were a favorite target. At one yard, 2,000 insulators were broken and 50 kegs of bolts were ground into the mud.

5/7/78 An energy fair was held by protesters.

5/26/78 The first in a series of wiener roasts was held. Several 40' wieners were roasted that night. A farmer held equipment placed off the easement of his property for ransom and was paid \$3,000.00.

6/2/78 Police began mailing protesters arrest warrants, instead of arresting them on the spot. One woman received several mail order felony arrests on that day. Another farmer sold keys for construction vehicles illegally on his land back to the utilities for \$500.00 per key. A detective agency was hired with a \$600,000.00 contract for 60-100 agents. At that time we had local sheriffs, state BCA agents, FBI agents, and two security agencies all running around catching each other.

6/7/78 Two "day riders" were arrested for allegedly attacking cranes.

6/19/78 This was again "tie a yellow ribbon week." Ribbons were placed at the top of 180-foot towers.

6/23/78 Land owners were threatened by work crews, some with butcher knives. Knives were pulled on protesters in bars and woman protesters were threatened with rape.

7/4/78 A family (4 adults, 3 children) forced a \$1500.00 settlement for a bulldozer off the easement by standing in front of it. (Usually in a case like this, the money was given to protest groups.)

7/**7**/**78** Three "tree climbers" were arrested in a plywood nest 150' up in a tower. We stated that in this case the powerline was good for some wildlife.

7/7/78 A worker was killed in a fall from a tower. Construction companies usually figure on one worker death per 100 miles of line.

7/16/78 A security agent wrote and distributed a fake newsletter which thanked "whoever was responsible for the death of the worker." This led to violence by work crews against protesters.

Late July Mechanical blackbird scaring devices frightened security guards. The courts called a grand jury. Grand Juries are dangerous to our civil liberties and are to be feared. Luckily, this one only served to charge arrested protesters with the same crime twice. More "tree climbers" were arrested. A protester was pulled out of the middle of a crowd at a picnic, arrested, taken to jail and beaten.

8/2/78 CPA co-op headquarters in the Twin Cities were occupied for a day.

8/27/78 A helicopter dropped a load of insulators in a field.

10/29/78 Twenty people were arrested at a demonstration at the powerline end terminal at Delano, Minnesota. After a jury trial all were acquitted.

And so ends this chronology of arrests, trashing and harassment. Many things have been forgotten or cannot be told.

NEVER NOTHING TO DO

Things were getting a little dull at work the other day so while at lunch with some co-workers I brought up the subject of James Watt's resignation and the appointment of William Clark as Reagan's front man at Interior. I was sitting at a table with several people whom I knew to be outspokenly opposed to everything. They were usually a lot of fun. These people ran the gamut of opinion from fundamentalist bigotry to unionizing baby sitters. They were all the victims of outrageous utility companies, nearsighted corporate management, steam roller government, poison purveyors, and all the other surefire conversation ammunition sources. I tried everything I could think of to provoke a dialogue of some sort: Nuclear power versus coal power, the big guy versus the little guy, toxic waste, war, religious freedom, Indian treaty rights, the sad fact that you can't find a decent avocado sandwich anymore. Nothing. It was like they had been lobotomized. All I got were some grunts, a few That's-a-real-shame's and a general consensus that There-is-nothing-we-can-doabout-it-when-Daddy Big Buckscalls-the-shots.

Well, they really got me down. That night I went home and just sat and wallowed hopelessly in apathy and resignation that our fate is

The incident at Delano ended most above surface protest. Towers, however, continued to fall. 15 completed ones to date have fallen. Countless other damage has been done. There were over 140 arrests. Most were dismissed but some people did time. The line now carries juice, sometimes, and then usually not very much. (There seems to be no place to sell it.) The coal plants in Underwood are not working properly. UPA-CPA had to truck in East Coast crude just to get the lignite to burn. Lignite is terrible stuff to work with. Mined at 40% water it is not good boiler fuel.

I have completely left out discussion of health hazards until now, and will touch on them only briefly. Throughout the protest we were worried about health hazards. Now we are being proven correct. The problems cover a broad spectrum: headaches, shocks, rashes, other skin problems, stray voltage, spontaneous abortions, deformities in live births and others. Cattle farmers have the worst problems. Emissions of nitrogen based oxides and ozone routinely exceed already high state standards. Complaints are ignored by officials.

Some say we have lost. Not so. This fight has not had its final battle. Tower steel works equally well for wind generator towers. (One has already made this transformation.) This fight gained the attention of the power establishment in America, and since not one major proposed powerline has been built, to my knowledge. But the energy wars are by no means over. We must never let down our guard. We must learn from our history.

This article is certain to fuel debate about non-violence and violence, the difference between them, what makes up each, and which is more appropriate. This debate must go on, we must be clear in our hearts and minds as to what we are comfortable with in our defense of Mother Earth. decided, not by people of wisdom, sensitivity, and far-sightedness, but by a handful of powerful shit heads. Doom loomed.

I felt like writing you people a letter telling you to forget the whole damned thing. Go home where you belong and buy something plastic and disposable like a good American should, and stop stirring us up. And I would have, too, but I was too busy throwing up my hands in despair and moaning, "Woe is me, pass a Wendy's burger."

That is, until I picked up a copy of USA Today. The old ire returned. After skimming over the day's catastrophies (most of which were due to that demon Corporate Greed), I turned to the section Across The USA. If there is ever any doubt as to the necessity of environmental activism, a synopsis of a single day's report from the homogenized national newspaper will quickly dispel such uncertainty.

Alabama: State senate passes a bill giving the state title to 7,700 acres of oil-rich offshore land claimed by the University of South Alabama: The fox is apparently guarding the henhouse in *Alaska*, too, where action on regulations of state-run aerial wolf hunting has been delayed until a spring meeting by the Alaska Game Board.

California state attorneys told the Supreme Court that Mendocino County's ban on state-authorized aerial spraying of phenoxy herbicides is pre-empted by state laws that allow it. The implications of that case are scary. And note ye doubters of the California corporate consciousness, that San Diego Gas and Electric will bite the bullet and tighten its belt by cutting its rate increase request for underwriting its nuclear power plant at San Onofre from \$109.1 million to a teensy \$60.3 million. And you environmentalists boast about sacrificing a little convenience to save gas ..

Lake Wales, *Florida*, cancer insurance salesmen are biting their nails instead of the bullet since three water plants were closed after another (apparently this was not the first) cancer-causing chemical was found in a municipal water plant serving 14,000 customers.

Grandview, *Idaho*, sees the EPA leveling more fines against Environsafe Services for more violations of PCB disposal rules, and the company already owes \$150,000. Environsafe? They must have had a good chuckle when they made that one up.

Earth Firstlers should watch the head of Indiana's new Commission on Environmental Policy. Governor Orr created the commission to deal with the state's hazardous waste problems. Maybe they can haul it next door to Peoria, Illinois, where that state's environmental watchdogs slapped a whopping \$1500 fine on Ashland Chemical Co. when one of its barges crashed into a bridge and dumped 8,000 gallons of oven coke (50% benzine 50% light crude and other oils) into what was once one of North America's most lovely and fertile rivers, the Illinois. Twelve days before that incident Archer-Daniels-Midland Company alledgedly dumped benzine into the same river just downstream from the barge accident. One of the watchdogs said, "They shouldn't have done that." Florida has nothing over Illinois, not even oily beaches

Speaking of money, and even-

tually someone does, at good ol' Seabrook, *New Hampshire*, the building costs of the nuke plant will increase \$1 billion over its ownerestimated cost of \$5.3 billion. ONE BILLION DOLLARS! That would save a lot of wilderness

Kids will be kids, but maybe not for long in Ambler, *Pennsylvania*, where a playground adjacent to a former asbestos dump site was closed after a study revealed asbestos fibre contamination.

Amarillo, *Texas*, EF!ers have their work cut out for them from Wyoming to the Texas panhandle; *Bechtel* (that magic word) along with Texas Eastern, Inter-North and K N Energies will be sucking water and \$3 billion for a coal slurry pipeline. Think about it.

In Vermont they won some and lost some: A contractor must replace a 400-foot wooded buffer between the Northern Connector Highway and the Ethen Allen home. But Vermonters are losing some free water because the state approved plans to build a hydroelectric plant on the Kinsbury branch of the Winooski River.

Washington's Columbia River near Richland may be contaminating spring water due to discharges into the river from a closed reactor at the Hanford reservation plant.

And to think that this was just from the December 8 edition of a national newspaper. I wonder what we could find if every EF!er reported from his own locality, and by extension, what we could do if every EF!er DID SOMETHING.


The reason I am pointing out all this depressing stuff is to illustrate my contention that there is no place on the planet where an activist cannot stay busy. The front lines are everywhere and a great deal can be done with only a few words like "We are watching" and a silent agitator on a piece of stationery mailed to those who are in control and sent every time there is a condition warranting public concern. Make up a bunch of them ahead of time ready to mail except for names. If the rapists know they are being watched, that there are people out there who really care on their own and are willing to take action by themselves, perhaps they will be more diligent and conscientious in their responsibilities. If you can follow up a note with other activity. fine, but one step is better than none.

By the way, a real aggravation to the power-wielders and a source of positive imagery for your purpose can be had by simply attaching a large EF! poster to your vehicle (or body) and parking it as near as possible to places where hearings on environmental matters are being held or political candidates are speaking. In the months to come there will be many opportunities for us to make ourselves evident to those who are running for public office at all levels of government. Wear an Earth First! t-shirt or hat.

For those of us who cannot be on the lines of direct bulldozer conflict, a little imagination and visibility can do a great deal to increase the power we need to make a difference. If you could be there when your local news team is filming some event that concerns "the cause" maybe the next time there will be two of you, and then the next time four of you and then eight... - \$4 Bill

Page 11 EARTH FIRST!

May 1, 1984



Deep ecology is understood and accepted by a growing number of Australians. The ecology movement is entering a new phase of maturity, commitment and purpose in Australia. Nonviolence is accepted as an appropriate approach to social action. Wilderness and rainforest preservation, and regrowth, are key issues facing Australia. Government bureaucrats and some politicans are seriously considering alternatives to the usual approach to economic growth in Australia.

These are impressions I have after spending two months with Australian eco-activists in 1983. Traveling in New South Wales. Victoria and Queensland, I spoke to groups of intellectuals, college students, members of alternative communities and teachers. I listened to numerous dicussions of deep ecology and alternative communities and interviewed some of the leading ecophilosophers and activists in Australia.

My audiences were all receptive to the basic tenets of deep ecology. Many people told me after my talks that they "felt like deep ecologists' but did not have the specific words to express their feelings.

Australia as a nation seems to be at a turning point. The dominant concern, as expressed in election campaigns and in the Franklin dam dispute, is jobs at whatever environmental cost. The primary political motive is expressed in terms of "getting the economy moving again ... " But the "green movement," both reformist and deep, is beginning to penetrate the dominant perceptions, and some politicians, journalists and philosophers are redirecting the discussions to explore the inherent weaknesses of the usual approaches to solving problems. New Age-high technology and deep ecology are two of the most discussed alternatives to the dominant modes of thinking about Australian society. **EARTH FIRST!** Page 12

Historical Perspective

The conservation-ecology movement in Australia is still young, dating from the early 1960's. From 1788 when the First Fleet brought English convicts and army officers to settle the continent with Europeans, through World War II, there were few attempts to understand the Australian continent on its own terms or to conserve its natural resources. Aboriginals were murdered. Rainforests were mercilessly burned or clearfelled to make way for cattle and sheep grazing and agriculture. European flora and fauna were introduced into Australia in an attempt to convert the countryside of Victoria and New South Wales into a proper English garden, while native species were despised as "inferior species." Most of the artists portrayed Australian landscapes from the perspective of nineteenth century European arcadian gardens. Stone age culture and unique flora and fauna were vulnerable to the European settlers with their ideology of progress, domination and economic development.

Some attempts were made in the nineteenth century to set aside representative examples of ecosystems; and the Royal National Park, near Sydney, was established by government decree in 1876 not long after Yellowstone Park was created in North America. In the 1920's and 1930's an odd collection of bushwalkers and architects formed the National Parks and Primitive Areas Council to lobby the government to establish more national parks. But no serious challenges to the dominant paradigm and attitudes were made until the 1960's.

The Australian Conservation Foundation, a Sierra Club-type reform group, was established in 1965. By the early 1970's ecology and conservation groups were active in Australia ranging from the May 1, 1984

THE EDGE: THE **MOVEMENT IN A**

moderate Wildlife Society to the more radical groups practicing direct action in rainforest preservation.

The conservation-ecology movement came of age in the late 1970's as the effective and affirmative alternative to usual modes of thinking. The campaign to end commercial whaling in Australia gained international recognition. Leading Australian philosophers and poets contributed carefully reasoned arguments defending the 'rights' of whales and calling for a total ban on commercial whaling in Australia. In 1979 the federal government appointed a commission to study the whaling issue and recommended closing the last whaling station on the continent. The American group, Friends of the Earth, published the report of the commission on whaling under the title The Whaling Question (San Francisco, 1979) and that book was used as a text by those in other nations seeking to ban commercial whaling. Also during the 1970's some labor unions began working on environmental issues; particularly the issue of mining and exporting "yellowcake" (uranium). Some union leaders organized "green bans" to blockade export of uranium. This alliance continues in the 1980's with sometimes tenuous connections between environmentalists and the Australian Labor Party (ALP) which controls the federal government and four of the six state governments.

The campaign to save the Franklin River and the wilderness of southwest Tasmania marked the coming of age of the ecology movement. Although this issue was developing during the 1970's in Tasmania it culminated in 1982-83 when it became a national and even international issue. In the federal elections of 1983, the "greenies" marshalled support for the ALP after that political party endorsed the "no dams" option on the Franklin. American newspapers and magazines covered the story and the drama of the nonviolent blockade of dam builders. The organizers of the blockade wrote a handbook on nonviolent direct action which was utilized by Earth First! in planning the Bald Mountain blockade in southwest Oregon in 1983.

People from all parts of Australia participated in the Franklin blockade. In my interviews with some of these veterans, I was told how deeply they were affected by the experience. Working in a risky situation with other committed greenies admist the grandeur, beauty and rugged mountains of southwest Tasmania, they said they developed a sense of love and commitment they had never felt before.

But the campaign to save the Franklin River also demonstrated the difficulties and frustrations of reforming a society dedicated to comfort and convenience. I spoke with Bob Brown, president of the Tasmanian Wilderness Society and

now a member of the Tasmanian parliament. "We never realized then how difficult it would be to get through conventional modes of thinking," he said. Participants in the Franklin blockade constantly discussed tactics and strategy and each time that they seemed hopelessly frustrated. Brown said, they came back to the purpose of their action: "We wanted to keep the Franklin River a free flowing river. We were dedicated to protection of the Franklin, not to our own problems.

While the Franklin River campaign was underway, other people in New South Wales were defending remnant rainforests from loggers and from the Forestry Commission. In Lismore county, people were lying in front of bulldozers and logging trucks.

The Big Scrub of northeast New South Wales was the greatest stretch of subtropical rainforest in Australia and perhaps the world. After a hundred years of clearfelling and burning, only small sections remained in the 1970's. My hosts at Bodhi Farm, near Nimbin, participated in these actions and gave me vivid accounts of their emotions. reasons and understanding of rainforests. (A movie, Give Trees a Chance, documenting these actions has been shown in America on Earth First!'s 1984 Road Show.)

John Seed from Bodhi Farm was called to trial on charges connected with the blockade the day I arrived in Australia. I attended the court hearing and although his case was deferred that day, his defense to the court is worth quoting,

"I respectfully submit, your Worship, that the defendants in front of this court were a key to saving rainforests. In the light of the ecological evidence, and the expressed desire of the people of this state, I suggest we should be receiving medals, not the maximum penalty under the law. ... I was arrested while attempting to show the police evidence of crimes committed by the Forestry Commission and the loggers. These crimes included the removal of unmarked trees, failure to follow the Standard Erosion Mitigation Conditions and logging without Environmental Impact Statement. The latter charge has since been proved by the Supreme Court. Not only did the loggers lose the case, the costs were awarded against them. I was arrested while attempting to show the police evidence of these crimes. When they refused to investigate, I allowed them to arrest me in protest."

At current rate of prosecution it will take until 1986 to try all the defendants of rainforests from the Nightcap action at a cost of hunby Bill Devall

dreds of thousands of dollars. The government is proceeding with the trials even though the Premier of New South Wales in announcing the Nightcap National Park said, "I know it was not everyone who thought it was a great thing to save the rainforests, but I'll make this prediction here today. When we're dead and buried and our children's children are reflecting upon what was the best thing the Labor Government did in New South Wales in the 20th Century, they'll all come up with the answer that we saved the rainforests."

At the Total Environment Centre in Sydney I talked with staff of the Australian Conservation Foundation who told me "John Seed and those guys who blockaded the loggers sure keep us honest. They make us think.



Thinking and Action

During my short visit to Australia five major conferences were held on environment, ethics and ecology indicating the pace of intellectual activity as well as political activity in 1983.

The landscape architect students at Royal Melbourne Institute of Technology and the University of Melbourne organized a conference titled "The Edge." Attended by over 500 students, teachers, activists and farmers, the theme of the conference was new perspectives on the Australian landscape and the quest for sustainable human communities.

During the "edge" conference an incident occurred, however, which illustrates the difficulties of trans-

ECOLOGY USTRALIA

lating ideas developed in the ecology movement into terms understood and accepted by people on the street.

The news media reported that vandals had doused an enormous 3000 year old Huon pine tree beside the Gordon River in the Tasmanian World Heritage Area with oil, burned it, and cut it up. "All that remains of one of the world's most ancient trees," said one reporter, "is less than a metre of charred stump and some smashed trunk nearby.

A spontaneous demonstration was organized with approximately fifty people marching from the university where the conference was underway through downtown Melbourne to the offices of the Tasmanian Tourist Bureau where songs were sung to "give trees a chance" and short speeches given demand-

philosophy in Australia. (Environmental Philosophy, edited by Mannison, McRobbie and Routley, ANU Department of Philosophy monograph).

Dr. Peter Ellyard, Minister of Technology for the state of South Australia where the major uranium mine (Roxby Downs) is located, opened the conference from the perspective of a practicing politician. He called development a "beautiful word" and chided greenies for ignoring the jobs issues. He called for more attention to discussions of changing the meaning of work and changing the basis of agriculture in Australia. For example, he called for game ranching kangaroos to replace cattle and sheep grazing. He also called for the feminization and "aboriginalizing" of Europeans in Australia, a theme



ing government rangers protect the World Heritage Wilderness Area. The peaceful demonstration was disrupted, however, by the arrival of a group of teenage boys on school holiday who shouted obscene slogans and screamed "we want jobs, to hell with trees." Meanwhile representatives of the tourist bureau were passing out leaflets to the crowd advertising the opening of a new casino and resort in Tasmania.

A major conference for "intellectuals" was held at the Australian National University in late August, sponsored by the Human Sciences program and the Department of Philosophy. A similar seminar held in 1980 resulted in the publication of a major book on environmental repeated by other speakers

Charles Birch, author of The Liberation of Nature, was most critical of the concept of intrinsic value in nature. He said he could not understand what deep ecologists mean when they talk of "thinking like a mountain," and he presented a hierarchial scheme of values. He challenged deep ecologists to make specific recommendations for resolving genuine value conflicts between human welfare and the welfare of other species or of an ecosystem.

Ariel Kay Salleh, speaking from a feminist perspective, criticized the patriarchial and hierarchical society as the basis of our problems and suggested that males who were writing about deep ecology were working through their own prob-

lems as men. Warwick Fox, a young philosopher at Murdoch University in Western Australia, read a germane paper on "The Intuition of Deep Ecology." He also wrote a paper for the deep ecology conference at Ballina entitled "Silence, Violence and Deep Ecology." He concluded,

"one of the central problems, if not the central problem, for us as deep ecologists, is ... to realize and maintain an awareness of wholeness. Certainly we can gain this awareness to some extent by studying the 'new physics': certainly we can gain it to some extent by studying ecology. But the only method that has been perennially advanced as the way of directly apprehending the fundamental interrelatedness of all 'things' (events), is the way of silence, the way of withdrawing our internal clamour from the world. Hence, my original claim; a deep understanding of ecology requires that we enter into the silence. Thereby we hope to directly experience a sense of wholeness and to live in that knowledge so that we are better able to present ourselves gently (or with minimum violence) in the process of the world.

Several other philosophers were critical of any spiritual-religiousintuitive or aesthetic paths to deep ecology. They were also critical of any attempts to integrate Eastern or Native American philosophies and practices into modern societies. In their view, deep ecology will be accepted only if some rational philosophy is developed and if some existing cultural meanings are used.

There is a rational basis of deep ecology, but it is based on Aristotle's theory of rationality. Presuppositions, "ultimate norms," intuitions and understandings preceed the rational articulation of the argument. It seems tha some commentators confuse the more narrow (and probably modern) idea of intellectualism with the deeper meaning of rationality.

One economist at the conference criticized the use of cost/benefit analysis in making environmental decisions. He demonstrated that the logic of these economists always leads to more and more destruction of wilderness and wildlife habitat. Instead, he suggested, we must change constitutions. For example, the UN Charter on Nature, passed by the General Assembly in 1983 could be incorporated into national constitutions. Something of this sort was done in the case of the southwest Tasmanian wilderness which was nominated to, and accepted by, the United Nations as a World Heritage Area and the Australian Supreme Court ruled that the government had treaty obligations to protect the wilderness

Australia is a signitory to the Antarctic Treaty and, while I was visiting, Australia hosted a general meeting of all nations with interests in the Antarctic, the last continental wilderness. Since decisions concerning the future of that continent will be made during the next ten years, some ecologists in Australia were urging concerted efforts to get constitutional protection for the flora and fauna and great wild spaces of Antarctica.

At the conclusion of the conference at ANU John Seed suggested that eco-activists must face up to the desperate situation on this earth. "Change is still possible," he said, "but not likely." Given the depression and apathy that many people feel when confronted with ecological realities, Seed suggested holding despair workshops rather than intellectualizing seminars during which people could expose their fears of extinction, nuclear warfare and destruction, and work through those fears to a positive, affirmative, realistic praxis.

John Seed organized a conference on deep ecology at Ballina, New South Wales, in early September. This provided a supportive setting for deep ecology. Over fifty people from many occupations, expressing diverse lifestyles, coming from urban and rural homes, gathered on the beach for a weekend of intense discussions which were counterbalanced by volleyball, surfing and birdwatching. An aboriginal elder opened the discussions by contrasting the Westerner's lust for knowledge and domination with the aboriginal's sense of place. Later we visited an aboriginal initiation site on the coastal sand dunes which had been used for hundreds of years to help young people understand their reponsibilities as adults and their relationship to the earth. The Bora ring, as it is called, is now surrounded by expensive homes in a subdivision designed by real estate agents. Teenage boys were doing "wheelies" on motorcycles through the site when we arrived.

Participants eagerly listened to talks on deep ecology and then formed circles to discuss such topics as rainforest preservation, alternative communities, the meaning of shifting paradigms, nonviolent direct action, deep economics, levels of consciousness, human population control, constraints on our actions, and our relations with the peace movement. At the selfevaluation circle at the conclusion of the weekend meetings there was strong, positive and affirmative consensus that deep ecology is "the only game in town worth plaving at this time" and that the "hundredth monkey" might be sitting in the circle.

Meanwhile, in the Blue Mountains of New South Wales, reform conservation groups were meeting at the Third Australian Wilderness Conference to discuss writing a national wilderness act for Australia and coordinate strategy in all states to protect remaining wild habitats. Mike McCloskey, executive director of the Sierra Club, brought lessons from the American wilderness movement.

The aboriginal land rights movement and the wilderness preserva-


tion movement have an uneasy alliance at the present time in Australia. Creation of new national parks frequently is seen as an infringement of traditional native uses of the area. There are parallels between the United States and Australian movements in this regard. In discussions with some native Americans concerning the Siskiyou mountains of northwest California I found great difficulty in reconciling the modern concept of "designated Wilderness Area" with native American cosmology and land use rituals. While both American and Australian ecology movements use ideas from "primal" peoples, the modern institutions such as National Parks and "designated Wilderness Area" are not adequate containers for the concept of "sacred land."

Ecology is a healing art, as well as a science. It is a sensibility as well as an argument from rational premises. And in the best Earth First! tradition John Seed and his friends have established a Nomadic Action Group (NAG) to nag politicians, intellectuals and ordinary citizens to face up to the choice between new age-high technology and deep ecology.

I came away from Australia sensing we can all be NAGgers. The deep ecologist as activist rather than ivory tower, urbanized intellectual, is a desperado and an ecomonk. We give our rave, our speech, and do our best to confound conventional thinking in the best tradition of the Australian bushranger. The image of ecomonk is powerful. The ecomonk is not self-serving but serving the larger whole, "organic wholeness, love that, not man apart," as Robinson Jeffers wrote. The ecomonk has a presence, resonance and understanding that simplicity of means yielding richness of ends is an appropriate lifestyle.

My last evening in Australia we celebrated the equinox at the Nimbin festival. On a grassy hillside that had once supported enormous rainforest trees, overlooking the volcano walls where remnant rainforests still survive, celebrants drummed up the full moon, "renewing the dreaming" that had been practiced by aboriginals for thousands of years on that continent. "The dreaming," say aboriginals, holds humans together with each other, with other species and with the sacred space. Drumming up the moon was an affirmation of our connections with earth, more fundamental connections than are accessible to scientific rationality.

Professor Bill Devall visited Australia last year. He is a leading student of Deep Ecology.




Rally against the Franklin River Dam in Sydney **EARTH FIRST!** Page 13 May 1, 1984

DEAR NED LUD DEAR NED LUDD is a regular feature in Earth First! for

discussion of creative means of effective defense against the forces of industrial totalitarianism. Neither the Earth First! movement nor the staff of Earth First! necessarily encourage anyone to do any of the things discussed in DEAR NED LUDD.

ROADS AND SURVEY STAKES by William Haywood

A well-known writer has advised: always pull up survey stakes. Certainly, the impulse to pull up stakes in the wilderness seems to be spreading. In some areas stakepulling seems to be endemic, much to the chagrin of Freddies and other land-rapers. Interestingly enough, it is not just wild-eyed environmental radicals who do it. Hunters of the old school, angered at the intrusion of roads into favorite hunting grounds, are doing it. Even miners are pulling stakes in some locales - although they are hardly motivated by lofty ideals. Instead, they simply wish to be left to their destructive activities in peace, undisturbed by rival rapists.



Unfortunately, most of the stakepulling currently taking place is of an unplanned nature, and hence is highly sporadic. A few stakes will be pulled up here, a few there, while most of the stakes marking a given construction project will be left undisturbed. Annoying to the agency or corporation which placed the stakes, certainly, but it is hardly a devastating blow against development of the wilderness. As a means of venting one's anger at the system this type of activity might be condoned, but as a means of stopping or even seriously slowing down the machine it is hardly effective.

Yet stake-pulling, systematically done, does have the potential to be a credible deterrant. Even if it does not ultimately deter a given project it will delay it and increase the cost. If done in enough places, the cumulative effects of the delays and cost increases (due to the necessity for repeat surveys) will almost certainly lessen the total number of new construction projects carried to completion. And the value of halting even a single wilderness development project is incalcuable.

When one encounters survey stakes in the wilderness, it is more likely than not that the stakes indicate a planned road. Roads are generally the first step in any serious development scheme; once the road is in. a host of other evils will follow. The ostensible purpose for the road may be a number of things: logging, mining, oil or gas exploration, even so-called recreation or fire control. Though this summary is based on experience with logging-road surveys, the basic principles should hold for other types of road construction.

some Freddy wishes to plan a road into the "Boondoggle Timber Sale." He takes out a topographical map and draws a line where he thinks a road ought to fit. Next, a crew goes out into the field and "flags" this line. This takes two people at most, and is a fairly simple operation. Conforming to the topography and

The initial stages of planning a

new road take place in the offices of

the bureaucracy. Let us assume that

trying to keep within a certain grade, the individual or crew ties a line of flagging (florescent orange is the color usually used by engineering crews - different colors may be used by others, such as timber crews) from trees and bushes along the way. The line of flagging may differ substantially from that originally drawn on the map, since the importance of keeping within a reasonable gradient is paramount. For instance, main logging roads seldom exceed an 8% grade, and most stretches are less. If the road were too steep, the logging trucks might be slowed down (an unthinkable thing), and worse yet, stretches of road steeper than a certain percentage may require paving (to prevent erosion) and hence the cost of construction would increase. If one encounters a line of flagging in the woods, but no stakes, it is possible that one has come across a road in this preliminary state of survey. If one will be back in the area, it might be more effective to wait until the project is more advanced before undertaking any monkey-wrenching. If one is not planning on returning, however, one might well remove the flagging. You will probably only have obliterated a day or two's work, however.

After the route of the road has been roughly flagged in, a more proper survey crew, usually consisting of anywhere from 3 to 5 people. is sent in. The purpose of this crew is two-fold. On the one hand, their survey will precisely fix the route of the road on the actual ground. At the same time, they will be gathering and recording data which will later be used to design the road. In the design of the road (usually done by a computer) such things as the amount of cut and fill, blasting (if any), need for bridges and culverts, and things of a similar nature are computed. Since this data is used to estimate the cost of construction, the information-gathering function of the survey crew is of considerable importance.

Following the line of flagging, this crew locates the center line of the road, marking it with a line of stakes. Since this is a more precise survey, the new line may end up deviating from the old line of flagging. Stakes are sometimes placed at regular intervals, say, every 50 feet. Usually, however, the stakes are placed wherever there is a "break" in the terrain. A break might be a minor

undulation in the ground, or it might be a more significant change in the slope. In complex terrain, such as a stream crossing, stakes might be placed a few feet apart. In level, unbroken terrain, they might be as much as 100' apart. Where a stake is placed is referred to as a "station," and various kinds of data are usually recorded at each station. A crosssection is generally run at each station. In a cross-section, an imaginary line is plotted at right angles to the center line of the road, and a profile of the terrain along that line is recorded. Cross-sections are generally done for a distance of between 50 and 100' above and below the center line of the road. Sometimes stakes are placed above and below the center line stake along the line of a cross-section ("crosssection stakes"), but this is unusual. Generally the only stakes placed during this phase of surveying are the ones along the center line (unless "reference points" are used, about which more later).

The crew takes and records the grade between stations, and at every station where the center line turns to the left or right, they record the compass bearing between that station and the ones both ahead and behind. This is of some importance if the stakes are later removed, since it is at least theoretically possible for the road to be relocated exactly by another survey crew following those bearings.

As the crew proceeds, they write a number on each stake. This number is the number of the station, and it also indicates the distance of that station from the starting point of the road (which usually is an existing road). Generally, a letter precedes the number on each stake. This letter may be a "P" (standing for preliminary) or a "PI" (meaning "point of intersection"). This latter designation is not always employed, but where it is it indicates stations where the center line changes direction, and where compass bearings have therefore been taken. While it is not really necessary for a monkeywrencher to understand the system of numbering stations, an explanation will be given for the benefit of the curious. Theoretically, the starting station would be zero (which would be expressed as "00+00"). But the starting point of a road is usually arbitrarily assigned a distance of 1000', to allow for later adjustments (1000' is expressed as "10+00"). If 10+00 is the starting point of a road, a station 50 feet further would be numbered "10+50," one 100' from the starting point would be "11+00," one 250 feet from the starting point would be "12+50," and so on. If one happens across the tail end of a line of survey stakes in the woods, and one reads "62+80," assuming that the road started at the customary

10+00, one can assume that the starting point of that line of stakes is 5,280', or a mile away.

Mad

As the survey crew moves from station to station, they also remove the original flagging (which often is some distance from the new center line), replacing it with new flagging, preferably placed directly over each station. In addition, the stakes themselves are often tied with bits of flagging, to render them more easily visible. (Sometimes the stakes are spray-painted with red or orange paint instead.) If a road is not built soon after a survey, the ravages of weather and rodents upon stakes is considerable. One or two years after a survey the writing on stakes is usually illegible; 3 or 4 years after a survey stakes are frequently completely eaten or rotted away. All this without the benefit of monkeywrenching!

Consequently, especially in cases where it appears likely that a road will not be built immediately, additional measures are taken to make it possible to locate stakes despite the ravages of time and the elements. This consists of the use of "reference points," or "RP's," as they are commonly called. At stations where the center line changes direction (which may or may not be indicated by stakes bearing the letters "PI") additional stakes are placed. Usually there are two such stakes, one on the uphill side of the station and one on the downhill side. These stakes (RP's) are usually not more than 30' from the station, and are nailed to trees if available. (In talus, RP's consist of thickerthan-normal stakes, called "hubs," pounded into the talus.) A compass bearing is taken and recorded from each RP to the station. Thus, if the centerline stake vanishes, if just one of the RP's can be located the original station can be re-established also (the distance between the RP and the station is also recorded).

Though the use of RP's seems to have been inspired more by fear of natural attrition of stakes than by any fear of monkeywrenchers, it is obvious that their use complicates the task of the saboteur. A conscientious stake-puller should make an initial, thorough search for possible RP's (which won't be as obvious as the centerline stakes). If none are found, fine. But if any are found, a thorough job of stake-pulling will require that all RP's be located and removed, along with the center line stakes.

Just before actual construction of a road, a final survey is done. The stakes along the centerline may be shifted a bit, uphill or downhill, in accordance with whatever design modifications have been called for by the computer. At this time, additional stakes are placed, well above and below the centerline. This is

these stakes "slope stakes" indicate such things as the top of the projected cut, the bottom of the fill, the position of culverts, etc. These stakes bear numbers indicating such things as the width of the roadway, angle and depth of cut and fill, etc. The cat operator does not actually read this information - these stakes are mainly for the benefit of the construction inspectors. During this final survey, additional flagging is placed to indicate the zone to be cleared of trees and other vegetation immediately prior to construction. Following "construction staking" there are for all practical purposes, three lines of stakes and three lines of flagging along the route of the road. If one has waited this long to sabotage a road project, it can be seen that one will have about three times as much work ahead of them than they would have had if they had acted sooner.

called "construction staking" and

A proper job of stake removal not only requires the pulling of all survev stakes, but the removal of all flagging as well. Leave no clue behind to make the task of future survey crews easier. One should carry a pack for the stakes - they will accumulate quickly. In fact, a couple of miles worth of stakes will probably be more than one person can comfortably carry. If conditions permit, one might periodically burn the accumulated stakes. If this is not practical, they should be hidden well away from the line of the roadway - preferably broken. Unfortunately, the only proper disposition for the obnoxious plastic flagging is to carry:it out.

It might be noted that roads can be built without benefit of elaborate surveys. In the old days, many lowgrade logging roads were built by cat operators who merely followed a line of flagging. Even today, roads are sometimes built without benefit of any surveying at all - the crude roads built by small-time miners are a good example. But the type of roads demanded by today's industrial logging methods simply can't be built by catskinners operating by "seat-of-the-pants" methods. The precise grades and curves required demand more than this. So a thorough job of stake-and-flagging removal on a road project means that another survey crew is going to have to go out before the road can be built. Granted, they may not have to repeat all of their previous work - if the centerline can be relocated in its original location, the cross-sections can be omitted, since they are already recorded. But even so, the amount of work may be considerable. Since surveying can be carried out in many regions only part of the year, stake pulling could easily postpone construction another year.

Page 14 **EARTH FIRST!**



DISABLING MOTOR VEHICLES OF ALL KINDS All (motorcycles, cars, trucks, heavy equipment):

1. Jam door and ignition lock cylinders with slivers of wood, a hard tough cement like "super glue," or silicone rubber sealant.

2. Pour a pound or more of sugar or heavy syrup into fuel tank. Amount depends on the size of the engine. The more, the better.

3. Pour a gallon or more of water or brine into the fuel tank. This is simpler and cheaper than using sugar, but the "down-time" is shorter.

4. Pour dirt, sugar, and/or salt into oil filler hole. This will not produce immediate results but can do extensive damage.

5. Pour water or syrup into the oil filler hole. Amount depends on engine size – at least 2 quarts for a V-8. The point is to make sure to use enough so the oil pump will draw only water. The water should maintain "oil" pressure without lubricating at all.

6. Slash tire sidewalls. Sidewall stabs cannot be effectively patched, whereas tread stabs can be.

7. Smash fuel pump, water pump, valve cover, carburetor, distributor, or anything else except battery (for your safety) or brake system (for their safety). Use sledge and a steel bar for precision blows.

8. Pour water, syrup, and/or dirt into air intake (the big hole usually right under the air cleaner). The more, the better.

Diesel engines and heavy equipment:


1. Smash fuel injectors with sledge and steel bar. They are expensive and very hard to remove when effectively smashed "in situ."

2. Pour dirt into gearboxes and hydraulic oil reservoirs. Do not tamper with brake sustem.

3. Cut hydraulic lines and hoses with cable cutters. Bolt cutters may

work, but a knife will not because of steel reinforcement in most hoses.

4. Smash hydraulic fittings and pistons with a sledge. Do not tamper with brakes.



DOWN TIME FOR HEAVY EQUIPMENT WITH RUBBER TIRES

Earth haulers, front end loaders, back hoes and many other destruction vehicles have great big hairyassed tires. These tires cost a lot of money, both to buy and repair, and can cause a large amount of down time for the company and project. One very efficient way to disable all tired vehicles is to use a large cold chisel and five pound sledge hammer on the lug bolts and nuts on every wheel of every piece of equipment on the construction site. Once you have properly destroyed all chances of easily removing the wheels for tire repair, stand back and launch a projectile of at least .357 of an inch and at 2500 feet per second or more into the sidewall of each tire. This bit of monkeywrenching should be done after all other activities are completed because it is a little noisy.

- Get that great EF! feeling Mr. Goodwrench

CORRECTING FOREST SERVICE SIGNS

This is for all of you frustrated artists who drive by the big."Land of Many Uses" signs and get pissed off because you know what the Forest Circus really means by that. Here is a way of making the signs more accurate.

You will need a sheet of ¼" plywood (other thicknesses will do, but they're heavier), some yellow paint (oil based), nails and glue. You will also need a router to engrave the lettering, and a saber saw to cut out the curves.

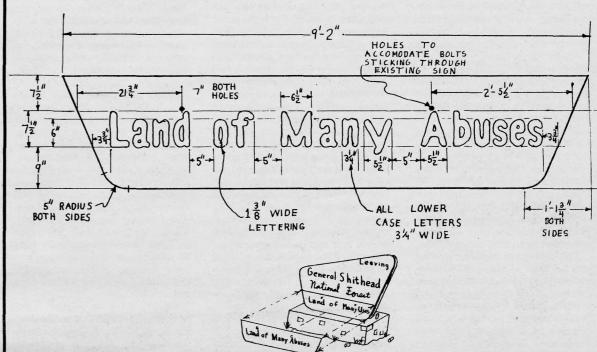
I assume that all of the signs have standard dimensions, but you should measure the sign you wish to modify, as some dimensions, especially those for the bolt holes, may be different.

Using the plan, lay out and cut the (replacement) bottom of the sign. It will be in two pieces, since most plywood is only 8 feet long. Paint it with a yellow paint as close to the Forest Service color as possible. Then, lay out the lettering from the plan, and use the router to engrave it into the wood. Make the letters in the same style as the Forest Service lettering so it will look as much like the original as possible. Use a drill or a hole saw to put two 11/2" diameter holes in the board. These will accomodate the bolts which stick out of the existing

sign. After the sign is finished, transport it as inconspicuously as possible to your target sign. Coat the back with glue. To hold it in place while the glue dries, use nails, preferably finishing nails. The corrected sign may not fit perfectly, but driving by at 60 mph, who will notice? Most people probably won't even notice your correction! (Except you and me, of course.)

Have fun with this, and I hope to see several corrected and accurate Forest Service signs as I travel next summer!

- The Mad Engineer



Dear Ned Ludd,

When releasing the air from tires by the use of a sharp object in the dead of night, do not wear a hat.

Tires and straw burned at the base of a tower will burn the galvanizing and temper out of mild steel tower bases.

– Bolt Weevil

Dear EF!

The short blurb in the last issue on sending in postage paid envelopes to offensive organizations really hit home. Friends and I have been doing this for quite a while with a wide variety of shitheadspawned envelopes and I encourage all Luddites to do the same. Envelopes are non-recyclable because of the gum. If you're daring, you can send your address in, getting even more offensive postpaid envelopes to play with. Hold a mailing party with your friends or search through Post Office trash cans for such "treasure."

– Imashi Thead Arcata, CA

Dear EF!

You provide a whisper of hope and inspiration to those of us back here in the ravaged East. A few of us have been revived a teenage past-time of billboarding. Old Doc Sarvis wouldn't have fared too well with the monstrous high-profile billboards we have back here. They don't burn and they can't be cut down. But we've found a good substitute:

All we need is a gallon of paint, some thinner, and an eight pack of

beer in non-returnable bottles with twist-off caps. (Yeah, I know I shouldn't be buying that non-returnable crap but we haven't found an acceptable substitute yet.) Just determine a good proportion of paint and thinner, fill the bottle, cap it, and it's ready to fly. We're trying to make people aware of how pervasive and obnoxious the damn things are. People are beginning to notice and someone else has begun to, hit billboards now on his own! - Ohio

Dear EF!

I read Dave Foreman's article, It's Time to Return To Our Wilderness Roots in the Dec. '83/Jan. '84 issue of Environmental Action. I spend more and more time in meetings and legislative halls and less and less time in the hills that I call home... and often wonder how far I can go before I lose what I'm fighting for. Please send me a copy of your journal.

– West Virginia



May 1, 1984

OF INDIVIDUAL SPECIES, ASSEMBLAGES AND BATS

by Reed Noss

The *Earth* comes first! On a smaller scale, one we can deal with as activists, that means the natural community or ecosystem. We strive to maintain its integrity, structure (characteristic species composition and diversity), and function (nutrient cycling, energy flow, climatic regulation, etc.). By looking at the entire system, we can avoid the conflicts, narrowness and bias sometimes imposed by worrying about the fate of individual species.

On the other hand, the idea of a whole ecosystem is somewhat abstract. We could lose a lot of species and still have a functioning ecosystem. Some type of system, albeit an impoverished and unstable one. would continue to function if every bulldozer ran rampant over the earth, or even if we detonated all our nuclear warheads. If we value natural ecosystem integrity, we must complement the whole ecosystem approach with a focus on the individual species and assemblages of species that are most imperiled by human civilization.

The concept of *indicator species* can be used to target for conservation those creatures that are least tolerant of our disturbances. Some species, often characterized as "opportunistic" or "weedy," will prosper in a human-dominated landscape. Non-native (exotic) species frequently become pests in a new environment without their customary predators and competitors. But other kinds of organisms are able to persist only in the largest and most strictly protected wilderness areas. Large predators, ecological specialists, and species dependent on patchy or unpredictable resources, large home ranges, and/or of low reproductive potential are particularly vulnerable to extinction from human modifications of the landscape.

Thus, species can be ecological indicators: some are indicators of disrupted, weedy conditions, and others of relatively pristine, whole ecosystems. The former can get along fine by themselves; the latter need our unmitigated defense. Despite any metaphysical inclinations, in conservation we should not treat all species as equal. If we focus our attention on the most threatened species and assemblages, we have a good chance of saving their respective ecosystems.

One group of organisms that has fared poorly since humans claimed the earth is the bats. Among mammals, the order Chiroptera is second only to Rodentia in number of species. Some 850 species, representing an amazing array of adapations, have been described. Insects, fruit, pollen, nectar, flowers, leaves, blood, fish and other vertebrates are among the food items selected by different kinds of bats. In numbers of individuals, too, they can be extraordinary. Sometimes they congregate in caves by the millions.

But these congregations are rapidly decreasing. People generally *hate* bats, perhaps even more than they hate spiders and snakes. Because bats have been so persecuted, they need protection above and beyond that of the particular ecosystems in which they function. The fact that they congregate in large numbers (in caves, trees, human structures, etc.) makes them especially vulnerable.

For example, 90% of the remaining Indiana bats (*Myotis sodalis*, a federal endangered species) hibernate in just nine caves. People have been known to wipe out an entire colony in a cave just for the fun of it. In a study of the endangered gray bat (*Myotis grisescens*) in Kentucky, a colleague and I found evidence of many former colonies that had been exterminated by man. Chiefly because of human persecution, the Kentucky population of gray bats had declined at least 89% from a past maximum.

People also make money killing bats. In the United States, particularly, pest control companies sell a fraudulent remedy of poisoning colonies that occupy homes and other buildings. The virulent poisons used are also a menace to human health, and new bats may come in after the others have been exterminated. Bat-proofing buildings (sealing openings) while the bats are away is an obviously better solution (although generally bats in a building do absolutely no harm), but the pest control bastards don't make as much money that way

What can we do to save bats? Habitat protection and public education are essential strategies. Both the foraging habitat, generally comprising extensive tracts of natural vegetation and unpolluted water, and the roosts (caves for many species, but also cliffs, large trees, and human structures in areas where natural ones have been eliminated) must be protected. But it is not enough to put a piece of land into public ownership, or conservation use. Even in a wilderness area, if people find a cave containing bats, chances are the bats will be eliminated. Unfortunately for those who like nothing "artificial" in a natural area, fences or properly designed gates may have to be placed around the entrances to these subterranean habitats. Particularly in maternity colonies and hibernacula, bats need to be left alone.

I know many so-called "conservationists" who are biased against bats, who flinch or "eek" when one flies by. Hence the necessity of education. We have all been fed an incredible amount of bullshit about bats. Do bats fly into your hair? Not if they can help it. Do bats commonly transmit rabies? No! This is one of the biggest fallacies, and willfully perpetuated by health authorities. A Florida county health official, who recently officiated the mass slaughter of several hundred bats harmlessly roosting in a junior high school gymnasium, claims that 20 to 40 percent of a bat colony typically harbors rabies. That is total nonsense! A correct figure, according to world bat authority Merlin Tuttle, is less than one-half of one percent. And neither healthy bats nor rabid bats attack people. They only bite in self-defense, and the teeth of many species are too small to break human skin (an exception is the vampire bat of the neotropics, which will feed on a sleeping human as readily as on a sleeping javelina).

The facts we must point out are that bats are tremendously important components of natural ecosystems, and directly help us by controlling insects, pollinating and dispersing food plants, producing guano for fertilizer, and a host of other functions. They are also amazing, beautiful and gentle creatures. Although some species have adapted fairly well to our modifications, others are critically endangered because of our ignorance, superstition, and cruelty. (For more info, contact Bat Conservation International, c/o Milwaukee Public Museum, Milwaukee, WI, 53233.)

The bats are just one example of organisms that require special attention beyond that of ecosystemlevel or wilderness preservation. Again, the holistic and indicator species approaches can be complementary. Ideally, we would concentrate on the most endangered elements at each level of biological organization, from genes, individuals, and species to ecosystems, landscapes and the biosphere.

Don't waste your time on laboratory rabbits, puppy dogs, dandelions, or even baby seals. That is *not* to say the cute and cuddly are unimportant, or unworthy of ourlove and respect. But other things, occasionally "ugly" to biased human eyes, are going faster toward oblivion. To preserve the integrity, structure and function of a natural Earth, we must concentrate on those forms that can least tolerate the cancer of humanity out of control.

DEEP ECOLOGY, ELITISM AND REPRODUCTION

by Reed Noss

Often in this journal, I read people lambasting the production of new *Homo sapiens*. This is understandable, for the excess population of our species is surely the single most important factor in the ruination of the earth. It follows that negative population growth is essential if we are to protect what is left of the natural earth, and restore what we can to that condition. I also agree that a healthy dose of misanthropy is crucial to conservation. But not an overdose! I will not go so far as some in Earth First! who claim that the earth is everything outside of humanity, everything that is not human or produced by humans. This is schizophrenia! Where does that leave us? Where do we belong if not here with Mother Earth?

I do find it odd that people writing in EF! find it necessary to continually remind EF! readers to curtail their reproduction. This is a waste of newsprint in a valuable journal. We are not the people who need reminding. What do you suppose is the natality for the average EF! household, compared to that of the average American? Or to be more extreme, compare our baby production to that of the average Catholic, the uneducated black or Appalachian, the poor Latin American, the African, the Indian? Who the hell needs educating about birth con-Page 16 **EARTH FIRST!**

tı

I will now step onto dangerous ground and assert that some of us deep ecologists have a duty to reproduce. A recent EF! letter referred specifically to this attitude, and called it "elitism." Well, god damn it, I'm called an elitist all the time (usually for trying to keep some natural areas inaccessible to the public, who usually screw them up) and think that maybe it is time to recognize a "deep ecology elite,' an ideological population of people who understand their kinship with the earth, their interdependence with other ecological entities, and their duty to fight for what they love and are. This is a true and ethical elitism, and has nothing to do with material wealth or political power. Remember, most people do not feel this way about the earth. Most people stupidly fear and reject any association with nature. Most people are "Me First!," not "Earth First!.'

Look around, and you will see that the people who do most of the reproducing are generally the people with the worst environmental attitudes, and/or the deepest ignorance about the need or methodology for contraception. Assuming that both nature and nurture (genes and learning) influence environmental awareness (although the genetic influence would certainly May 1, 1984 be very indirect), this suggests that the ratio of Earth-despoilers to Earth-protectors is increasing at a geometric rate. I am not so foolish to suggest that we attempt to beat the despoilers in the reproductive game, or that we eugenically breed a population more receptive to environmental values. Both would be impossible, not to mention totalitarian. However, I would suggest that we attempt, through education and communication, to share our awareness of deep ecology with those who really need it, but at the same time not "unbreed" ourselves out of existence.

There is a correlation between intelligence and environmental awareness, although the scatter is obviously large. We all know people who, by conventional definition, are "intelligent" (good old Jim Watt?), but are dumb as shit when it comes to understanding our relationship with nature. Yet it takes an ability to understand relationships, i.e., intelligence, to be a deep ecologist. Intelligence being largely genetic (identical twin studies show this well), there is thus a genetic component to deep ecology. But learning, of course, is more important.

Inherited intelligence only sets the stage for what can be absorbed. A lot of us come from parents who had negative environmental attitudes, and had to somehow get our understanding of nature "on our own." But it wasn't completely on our own. We all had mentors, teachers in person and in literature, who influenced us. And a *parent* can be an effective environmental educator. Kids I know who come from parents with decent environmental perspectives almost always share that perspective, and retain it as they grow. We need more kids like this, not fewer.

Having a kid is as natural a thing as you could possibly do. Ecologist Dan Kozlovsky, whose book I reviewed in the last Yule issue of *EF*!, wrote: "We instinctively recognize that for our psychological wholeness, male and female, we must have the experience of generating new human beings. It is a central aspect, perhaps the overriding concern of our animality." Kozlovsky realizes, of course, that "we will need a long period of negative population," and therefore that no one should have more than two children.

None of us needs to feel guilty for not having kids, but neither for having kids, as long as we do not over-produce. There are enough people who cannot or will not reproduce that the population will stabilize and then decline to a reasonable level if no one has more than two children. And the people who possess and can share the awareness of deep ecology are the best equipped to bring a child into this wounded world.

I am not defensive about my own reproduction. My wife and I have one child, and she is the beautiful result of a deliberate and conscientious decision. We may have a second child, though probably not. I will admit that I get angry, in fact *damned* pissed, at those who have more than two children these days. I see little excuse for anyone in the world (except in the *most* primitive cultures) not understanding the problems of overpopulation.

I also know that I, and everyone who reproduces, have a responsibility to nourish my child with an understanding of the kinship and interdependence of all life. A person with such understanding can make a positive contribution to conservation, more than compensating for the resources he/she consumes (for example, the people active in EF!). There have to be people to keep up the fight, which will probably continue until the extinction of our species, when the present generation of activists is gone. Call me an elitist if you like, but I say that all people are not equal in comprehending or defending the Earth!

Reed Noss is an ecologist in Florida and a regular Earth First! contributor.

all ohts reserved to authors

ARMED WITH

VISIONS

bracing

My ear to the tree

BOB ARNOLD

The Longh

I hear for miles.

COYOTE MANTRA

LEAN, LEAN KEEN AND INSTANT STEADY THROUGH SAGE SILENT ON SAND OVER, UNDER AROUND AND THROUGH Culture contains the seed of opposition becoming the flower of liberation

Chip Rawlins

Rattlesnake Dick's Place

THE FLOW

Why? The river flows narrow and tight, yet it rushes and pulls with unyielding spirit. It never gives up. There are times for stillness and times for reflection, but the push is ever onward ever forward - never back.

I have been caught in bottomless whirlpools twisting and fighting with all my strength only to grow limp and weak, willing to revolve in static motion. I have floated on my back, lazily, with the sun warming my belly and the currents caressing my neck, but my eyes were shut and I never saw where I was going - and when I got there it wasn't where I wanted to be. But it was easy.

Now I am like a salmon - I fight the flow. The rocks may rip at my flesh; the water's strength may test my will, but I continue to search for my place. Only now I don't travel when the water is muddy; I look where I am going. I take time to glide in green pools, the shafts of clear light fluttering and sparkling on my silken skin.

I touch bottom sometimes, but it is a resting period, and the sand waves against my form in a soothing rhythm of continuity while I wait. And I do wait because I've learned, although I must continue my personal quest, the river is the master, and I must be attentive to its power, to its whims, to its directions.

Sometimes we may be at odds, and I may try to change its course or soothe its ripples make it gentle when it roars in furious torrents, make it stop when I need a rest or when I dont want to go forwards or backwards, when I just want to stay, to be. But I never can. I never will. The river is the master; that is why.

> Judy Connelly Trinidad

THEY WANTED ME TO IDENTIFY THE HANDS

Libut you'd be surprised how difficult it is to remember your children those hands reaching up, in prayer, eating, oh you'd think a mother could remember, so I turned the glass studied the way they bobbed a slow sign language the people speak the ones who cannot talk floated in a little dance one with the other and the soldier took the jar, shook it again, and I said maybe, perhaps, maybe I'll see her maybe she'll wave to me, a person gets used to this kind of thing, it happens so often, she'll want her hands back, want to visit her friends in Chicago, they talk of sanctuary,

they talk of sanctuary, or in New York, Los Angeles is it warm there] the angels] she'll not need gloves she'll be at home in a strange country.

> Joe Napora Oxford

ODE TO THE DUNE

at Funston and Rivera Streets surrounded by the city grid San Francisco

Happy as a weary traveler having arrived at this passageway left open this remnant of living fabric of our mother's skirt this dune I climb up as eagerly and hungrily as the opossum birthing who has sixteen seconds up the damp and grassy trail The nipple I find the milk of hope knowledge of longevity warmth of kin this wild marahroots deep in native sand

greets me flowering.

Nancy Morita

(marah: Indian name for native wild cucumber)

On April 21, 300 Earth Firstlers and friends filled the meadow at San Jose Family Camp in the Sierra Nevada to celebrate John Muir's birthday and to tell the water development interests of California "NO!" to plans to further dam and destroy the singing Tuolumne River. River runners Kathy Crist and Don Presley MCeed the rally which began with Johnny Sagebrush and his soul-stirring songs "The Buffalo Are Gone," "Thinking Like a Mountain" and a newly-written hymn to the Tuolumne. John Amodio from the Tuolumne River Preservation Trust discussed threats to the river and efforts to have it designated a National Wild River.

Professor Bill Devall discussed the historical significance of the Tuolumne, pointing out that the modern environmental movement was born with John Muir's battle to prevent the destruction of Hetch Hetchy Valley in Yosemite National Park by O'Shaughnessy Dam 70 years ago.

Former California Resources Agency chief Huey Johnson, who filed the famous California RARE II lawsuit, wore an Earth First! hat and exhorted the enthusiastic crowd not to "compromise." He drank a toast to John Muir and EF!. Public lands expert Bern Shanks traced the history of water development projects in the United States and called for the removal of O'Shaughnessy Dam and the freeing of the Tuolumne.


Environmental singer Bill Oliver from Austin, Texas, was a hit with the crowd in the meadow with his witty "Have to Have a Habitat" and "Shopping Mall." Marcy Willow encouraged everyone to fight no matter what the odds and called the veterans of the Kalmiopsis Blockade up to sing "Take Your Bulldozers from Under our Noses. Dave Foreman, in characteristic style, roared against the despoilers of the wilderness and promised that the Earth First! flag which flew at the Franklin River blockade in Australia would fly on the Tuolumne if political efforts to save the river failed. He asked the audience to close their eves and imagine the California that John Muir knew. A chant of "John Muir, John Muir' began softly and soon reached a crescendo. When everyone opened their eyes, John Muir stood before them. In a lilting Scottish brogue, he told them to "seek the glad tidings of the mountains" and to "hold on!" and fight for the wilderness.

The rally finished with two and a half hours of music from the rollicking California Zephyr band, Jonathon Richman and the Sierra Snowmen, and a crazed audienceparticipation version of Johnny Sagebrush's Wild Goose Band.

Jack Fisher treated the hundred Earth Firstlers remaining that night to a chicken barbeque, Dave Foreman told the true story of Easter, a California Earth First! network meeting laid the groundwork for further EF! action and communication in the Golden State, and a fireplace jam session with Jonathon Richman, Bill Oliver, Johnny Sagebrush and the fiddle player from California Zephyr rocked everyone still present and awake.

Thanks go out to all the speakers and musicians, the organizers of the event and to the enthusiastic crowd. Special thanks to Lee Stetson for his powerful portrayal of John Muir. And – thank you! to the terrific staff of San Jose Family Camp for above-and-beyond-the-call-ofduty hospitality.

Page 18



HAPPY BIRTHDAY, JOHN MUIR!



Huey Johnson: "Don't Compromise."

SAVE THE TUOLUMNE!

EAB H FII

Professor Bill Devall

Thanks to Kathy Trendler and Mike Roselle for organizing the Tuolumne Rally!

EARTH FIRST! May 1, 1984



Johnny Sagebrush and Nagasaki ride again.




Dave Foreman in a calmer moment.



Ric Bailery, Dave Foreman, Marcy Willow and Mike Roselle sing "Take Bulldozers From Under Our Noses."

DAMN HETCH HETCHY DAM!



M.C Kathy Crist



Bill Oliver from Austin, Texas



USGS TOPO MAPS **JUST \$2.00**

The US Geological Survey sells you their topo maps for \$2.25 and most private deal-ers charge \$3.50 or more. Earth First! sells them to you for only \$2.00! To order, sim-ply send us a list of the maps you want (in alphabetical order by state specifying 7½ to 15 minute quads) with a check to "Earth First!" at \$2.00 each. There is a mini-mum order of 5 maps or \$10. Be sure to use the correct USGS name and scale for your maps or there will be a delay in ordering. Maps will be shipped directly to you by USGS and you should receive them about 2 weeks from the them about 2 weeks from the time you send us your order. Contact the USGS (or EF!) for state indices. Order maps from Earth First!, 230 West 7th Ave., Chico, CA 95926. Special USGS maps (National Parks, States, 1:250,000 and others costing \$3.60 from USGS) are \$3.00 from Earth First! First!

	Beyond the Wall By Edward Abbey	Thes tacu
	 What do Wallace Stegner, Edward Hoagland, Jim Harrison, Thomas McGuane, and James Dickey have in common with Larry McMurtry? They all agree that Abbey is "the Thoreau of the AmericanWest." Here is Abbey at his best on a lyrical journey through miraculous, wild places from Alaska to Mexico—well beyond the constraining wall of contemporary life. First Edition Hardcover Signed by Edward Abbey \$25 from EARTH FIRST! POB 235, Ely, NV 89301 	dese
•		••••••
•	BOOKS FOR SALE	
	Edward Abbey Desert Solitaire. Hardbound first edition. With dust jacket. Autographed. The Monkey Wrench Gang. Hardbound first edition. With dj. Slickrock. Hardbound first edition with dust jacket. Oversize photobook with Philip Hyde. Black Sun. Hardbound with dust jacket.	\$40.00 \$35.00 \$75.00 \$15.00

LIMITED HORIZONS SURVIVAL PROGRAM

se 6, 12, 28 day courses are taught in the specular Utah/Colorado border area and include ert, canyon and alpine terrain.

This summer challenge yourself!

For Free Brochure Write: P.O. Box 5095 Durango, Colorado 81301 Please specify courses of interest. (303) 259-1754

	Wallace Stegner	
	The Sound of Mountain Water. (Glen Canyon) Paperback.	\$ 6.00
	Angel of Repose. Hardbound.	\$ 6.00
	A Shooting Star. Hardbound.	\$ 6.00
	Assorted	
	• Mountain Man, Vardis Fisher. Hardbound w/dj	\$10.00
	The Mothers, Vardis Fisher. Hardbound 1st ed.	
	(Donner party)	\$20.00
	The Way West, A.B. Guthrie, Jr. Hardbound 1st ed.	\$10.00
	A Texan in England, J. Frank Dobie. Hardbound	\$10.00
	Up the Trail from Texas, J. Frank Dobie. Hardbound.	\$ 7.50
\$40.00	Track of the Cat, Walter Tilburg Clark. Hardbound 1st.	\$15.00
\$35.00	The Names, N. Scott Momaday. Hardbound 1st	\$10.00
	Ape and Essence, Aldous Huxley, Hardbound 1st US. ed.	\$10.00
\$75.00	Rain in the Doorway, Thorne Smith. Hardbound.	\$ 7.50
\$15.00	Mountain Time, Bernard DeVoto. Hardbound.	\$ 7.50
	The Hour, Bernard DeVoto, a master of the intoxicating	
	phrase, DeVoto writes of the cultural importance of hard	
	liquor and the only hour – the cocktail hour.	
\$45.00	Hardbound 1st w/dj	\$15.00
\$25.00	Ninety-Two in the Shade, Thomas McGuane.	
\$25.00	Hardbound 1st w/dj	\$20.00
\$10.00	The Big Sky, A.B. Guthrie, Jr. Hardbound	\$10.00
\$10.00	The Long Naked Descent into Boston, William Eastlake.	
\$ 9.00	Harbound 1st w/dj	\$20.00
\$ 6.00	and the second	
\$ 4.00	ADD \$1.00 per order for postage.	
	All items are one of a kind.	

Send to: EARTH FIRST! BOOKS, POB 26221, SLC, Utah, 84119

EARTH FIRST! IS PLEASED TO OFFER FOR SALE THE ART OF LONE WOLF CIRCLES

Inspire the passionate, offend the timid, awaken hidden urges in your hippie friends with limited lithographs from the wilderness recluse. Images and patterns to celebrate the magic blending, the wordless truth, the indominatable spirit of the grizzly and the pacing wolf.

B. Traven

US 1952 worn dj

Rebellion of the Hanged. Hardbound first edition,

General from the Jungle. Hardbound 1st w/dj

The Kidnapped Saint. Hardbound 1st w/dj

Creation of the Sun & the Moon. Paperback.

To the Honorable Miss S Ret Marut. Paperback.

The Carretta. Hardbound 1st ed. w/dj

The White Rose. Hardbound 1st w/dj

The Death Ship. Paperback.

#1

Each of these images is a collector's print, strictly limited to only 100 of each, signed, numbered and matted

for framing. \$30.00 each in galleries \$25.00 to Earth First! subscribers 1/2 of ALL PROCEEDS GO DIRECTLY INTO THE EARTH FIRST! GEN-ERAL FUND Send your order to


Earth First!

POB 235

Ely, Nevada 89301 indicate print # you wish to order



THE GREAT EARTH FIRST! SUBSCRIPTION CAMPAIGN



EXTRA COPIES OF

EARTH FIRST! AVAILABLE Spread the word about Earth First! Con-

Spread the word about Earth First! Con-tact us to arrange for extra copies of *EF*! to distribute in your area. If you can make good use of extra copies, we will bulk ship a dozen or two to you every issue. *Try to get others to subscribe!* Write us at 230 W 7th Ave, Chico, CA 95926 for this. We also have back issues of *EARTH FIRST*! available. Let us know which issue(s) you would like a copy(ies) of Please send \$1 postage (first class) for each copy or appropriate third class postage for several. Back issues should be ordered from POB are: are

EOSTAR Mar. 20, 1982: Nukedump in Can-yonlands, Mardie Murie Interview, Coors Wilds, Why the Forest Service Sucks, Boycott.

Hoycott. BELTANE May 1, 1982: Little Granite Creek (Gros Ventre) Oil Rig, G-O Road, How Seismic Survey Crews Work, Jail: A Primer (Preparing for Civil Disobedience Arrest). LITHA June 21, 1982: McKinley Grove Bequoias Threatened, 22 Things to do as an EECon

EF!er.

SAMHAIN Nov. 1, 1982: BLM Wilderness Corruption in Utah Exposed, Abbey on Books & Gurus, Closing Roads, Forest Ser-vice Assault on Big Wilderness, Nuclear War as an Ecological Issue, Guidelines on EF! Wilderness Proposals. YULE/BRIGID Dec. 21, 1982: Battle of Salt

Creek, Nightcap (Australia), Bisti, Closing Roads, Primeval Wilderness Management, Earth Bonding (very few copies left).

-EOSTAR Mar 21, 1983: Franklin River (Australia), Salt Creek Arrests, Kalmiopsis & Siskiyous, Deciduous Forest Preserve, Ned Ludd's Tool Box: The Cutting Torch, Disman-tle the Wilderness Act!, Road Show Diary, Bisti Circus Creative Littering

SAMHAIN Nov. 1, 1983: Sinkyone Blockad YULE Dec. 21, 1981: EF! Road Show over view, tree spiking, EF! Preserves. BRIGID Feb. 2, 1982: Oil & Gas Leasing in Wilderness Areas, Dave Foreman's EF! arti-cle reprinted from the *Progressive*. SAMHAIN NOV. 1, 1983: Sinkyone Biockad Forest Wilderness Campaign, Rainfore Burgers, Bald Mountain in Retrospect, Eart First!: The First Three Years, Review of Conservation Biology, Salt Creek as an Epi Poem.

Utah Wilderness Proposal, Black Rock

BRIGID Feb. 2, 1984: Oregon RARE II Suit, Idaho Wilderness, Forest Service Arrogance Unveiled, Smoke Bombs, Stopping Trapping, Coors Invades Stopping T Shenandoah

EOSTAR March 20, 1984: Burger King Pro-test Set, Shipwrecked Environmentalism, Solomon Islands, Bald Mt. Road Crumbles, Southern Utah Wilderness, Dave Brower: Muir's Disciple, Tree Spiking.

OUT OF PRINT ISSUES: Aug. 1, 1982 Sept. 21, 1982, Aug. 1, 1983, Sept. 23, 1983.

fund most of the work of the Earth First! movement: the Bald Mountain Road Blockade, the RARE II lawsuit, EF! state wilderness proposals, expenses for traveling EF! organizers and much more. Not to mention publishing the most exciting and innovative publication in the environmental movement! With more subscribers, we can not only reach more environmental activists with the Earth First! message but we will also have more money to do the hard work of no-compromise conservation: fighting the destruction of the tropical rainforests by American corporations, opposing the Canyonlands Nuke Dump, preventing the construction of additional dams on the Tuolumne River, developing ecologically reasonable wilderness proposals for national forest and BLM lands, maintaining SWAAT Teams (Save Wilderness At Any Time) to immediately leap the defense of threatened wildernesses, and inspiring the environmental movement to operate with ethics, vision, passion and courage.

Subscriptions to Earth First!

Our goal is to double the number of paid subscribers to Earth First! during the next year. And we need your help! Awareness of Earth First! is best spread by word of mouth. YOU can help us reach more tree-huggers and sagebrush-lovers. YOU can help us fight for natural diversity wherever it is threatened. And to further encourage you to help us gain more subscribers, we are launching the GREAT EARTH FIRST! SUBSCRIPTION CONTEST. Prizes will be given for the number of new subscriptions you help us get:

* GRAND PRIZE - 10 DAY FLOAT TRIP ON THE LOWER CAN-YONS OF THE RIO GRANDE with Kingfisher Float Trips. (Minimum 20 new subscriptions to qualify.)

* SECOND PRIZE - Any regularly scheduled backpack trip with Howie Wolke's Wild Horizons Expeditions in the Northern Rocky Mountains or the deserts of Utah or Arizona. (Minimum 20 new subscriptions to qualify.)

THIRD PRIZE - 3-day Llama pack trip for 2 in the Southern Oregon wilderness with Siskiyou Llama Expeditions. (Minimum 20 new subscriptions to qualify.)

* TEN OR MORE SUBSCRIP-TIONS - Your choice of any EF! t-shirt, hat or calendar.

* FIVE OR MORE SUBSCRIP-**TIONS** - Your choice of any two EF! bumperstickers or 2 sheets of Silent Agitators.

* GIFT SUBSCRIPTIONS - For each gift subscription you give, you receive the EF! bumpersticker of your choice or a sheet of Silent Agitators.

HOW IT WORKS

The new EF! subscription blank has a space "Referred By." Put your name in that space for any gift subscriptions (or for .your own resubscription – that counts, too). Write us for extra copies of EF! to give to others to encourage them to subscribe. Put your name in the "Referred By" space in the subscrip-tion form in all of those copies of EF!. Or send us the names and addresses of people to whom we should send free sample copies of Earth First!. We'll mark your name in the "Referred By" space in all those copies we send out. All subscriptions coming in will be tallied. As soon as you get 5 or 10 subscriptions credited to you, we'll let you know and you can order your prize. The GRAND PRIZE (and Second and Third) will be determined on November 1, 1984.

Earth First! The Radical Environmental Journal is an independent entity within the broad Earth First! movement and serves as a forum for the no-compromise environmental movement. Subscriptions go to publish this newspaper and to fund a variety of Earth First! actions. Please subscribe or resubscribe today!

k- Clip a	and send to EARTH FIRST! PO Box 235, Ely, NV 89301	
at .	Here's \$10 or more for a one-year subscription to Earth First	
n,	Here's \$10 or more to resubscribe to Earth First!	Send EF! First-class. ——Here's \$10 more.
in p, er .	Here's \$250 or more for a life subscription to Earth First !	Send EF! Airmail Overseas.
e	Please send a gift subscription to the person below. Here's \$10) or more.
e,	I'm broke. Please send me a subscription for \$	
st h of	Please change my address:	Left
c	Referred by	
Name	9	
Addre	ess	
City_	State	Zip
The E	EF! subscription list is kept entirely confidential. You are welcome t	o use, an alias. GIFT
	EARTH FIRST!	SUBSCRIPTIONS

LIFETIME SUBSCRIPTIONS

Tired of that little red check mark every year? Want to really help Earth First! and insure that you'll get Earth First! The Radical Environmental Journal for life (yours or ours - whichever is shorter)? Then become a life subscriber! Send us \$250 and you've got it. Or, if you prefer, make a tax-deductible contribution of \$500 or more to the Earth First! Foundation and you will receive a lifetime subscription to Earth First!.

Introduce others to Earth First! and receive the EF! bumpersticker of your choice, 10 silent agitators or a little monkey wrench for each gift subscription you make. Indicate what you would like on the subscription form.

May 1, 1984

Page 22 **EARTH FIRST!**

EARTH FIRST! TRINKETS & SNAKE OIL

T-SHIRTS

DEFEND THE WILDER-NESS – **The** Monkeywrencher's shirt. Drawing by Bill Turk. Silver design on black or black design on

white. 100% cotton. ALSO AVAIL-ABLE IN WOMEN'S FRENCH CUT.

TOOLS – John Zaelit's powerful impression of wilderness defense both old and new. Black design on

THE CRACKING OF GLEN CANYON DAMN –

Jim Stiles' infamous masterpiece.

Keep on praying for that one little

precision earthquake! Black design on blue or tan heather. 75% cotton/

FUCK BECHTEL – Tell the ultimate multinational corporation what you think of them. Designed by Bill Turk. Red and black "Bechtel Logo" on blue. 100% cotton.

EARTH FIRST! – Fist with words "EARTH FIRST! No compromise in Defense of Mother Earth" in black on green or red or green on

Black only. 50/50.

25% polyester.

tan or blue. 100% cotton.



BUMPERSTICKERS

Long-lasting vinyl—white with green ink. Current slogans: EARTH FIRST!

REDNECKS FOR WILDER-NESS

BOYCOTT COORS "BEER" DAMN WATT, NOT RIVERS DRILL WATT, NOT WIL-DERNESS HAYDUKE LIYES

NEW BUMPERSTICKER EF!'s endorsement for the '84 presidential campaign:

ANYONE BUT REAGAN Red and blue on white. Be the first on your block to have one.

GOOD NEWS

We have about 20 first edition hardcover copies of *Good News*, Ed Abbey's outstanding novel of after the fall of civilization. All are signed by Abbey. These are definitely collector's items and we are charging accordingly! \$20 postpaid. They won't last so order yours now.

SILENT AGITATORS

Fun to stick anywhere—bar, bathrooms, Freddie offices dead bulldozers, etc. **ÇOORS**—Black words on yellow paper:

Coors is Anti-Earth Coors is Anti-Women Coors is Anti-Labor AND IT TASTES AWFUL! BOYCOTT COORS

EARTH FIRST! – Green EF! logo with words "EARTH FIRST! No Compromise in Defense of Mother Earth" in red ink. Smaller size (shownbelow) 30 for \$1! (20¢ postage.)

in the Defense of

<u>N</u>ARANAN SI

WHILE THEY LAST -

THE 1984 EARTH FIRST!

CALENDAR

ONLY \$3 postpaid

るのでのの

yellow. 100% cotton. ALSO AVAIL-ABLE IN FRENCH CUT IN WOMEN'S SIZES – 50/50. **NEW CAMO CAPS** We're getting new camouflage baseball caps. They're 100% cotton front and back, imprinted with the EF! fist logo and the words "Footh First log compare

cotton front and back, imprinted with the EF! fist logo and the words "Earth First! No compromise in defense of Mother Earth" in black. \$7.00 postpaid.

* HAYDUKE LIVES EMBROIDERED PATCHES

Due to popular demand we have finally done up some embroidered patches. These are 3-inch diameter circles with a red monkeywrench and the words HAYDUKE LIVES in red on black. Sew them on your pack, hat, coat, whatever. If interest is sufficient, we'll do some additional styles. \$3.50 postpaid.



PRICES FOR EARTH FIRST! TRINKETS

	postpaid
	prices
• T-shirts	\$8.50
French-cut T-shirts	\$9.00
Bumperstickers	\$1.00
• Silent Agitators (30 EF! or 10 Coors)	\$1.25
Monkeywrenches	\$1.00
EF! Camouflage Baseball Caps	\$7.00
• • 1984 Earth First! Calendar	\$3.00
1984 Western Wilderness Calendar	\$8.00
Li'l Green Songbook	\$2.00
Hayduke Lives Patches	\$3.50
Beyond the Wall	\$25.00
Good News	\$20.00

EARTH FIRST! TRINKETS ORDER FORM

Make out checks to "Earth First!" or send cash. Mail to: Earth First!, POB 235, Ely, NV 89301. Write us for details on wholesale orders. Please send cash for orders of \$5 or less. Please allow 5 weeks for delivery (contact us if it has not been received by then). First class delivery can be arranged.

many		Total
	T-SHIRTS	
	EF! Fist Size Color French cut or regular	
<u>.</u>	_ Glen Canyon Damn Size Color	
	_ Defend the Wilderness Size Color French cut or regular	
1.	Fuck Bechtel (blue) Size	
	Tools Size Color	
	BUMPERSTICKERS Earth First!	
	Rednecks for Wilderness	
- d	Boycott Coors "Beer"	
	- Hayduke Lives	
	Anyone But Reagan	
	SILENT AGITATORS Earth First! (30/sheet)	
	Coors (10/strip)	
	CALENDARS 1984 Earth First! Calendar	
	1984 Western Wilderness Calendar	
	SNAKE OIL Monkeywrench(s)	
	. EF! Camouflage Baseball Cap(s)	
	Li'l Green Songbook(s)	
-	Hayduke Lives Patches	
	BOOKS	
	. Beyond the Wall	
	Good News	
	OKAY, HERE'S	
SEND 1	YO:	
Name		
Address		
City	State 2	Zip

Page 23 EARTH FIRST! May 1, 1984



BOX 235 ELY, NEVADA 89301

MAY 1, 84

Bulk Rate U.S. Postage PAID Chico, California PERMIT NO. 700

TO:

384